



# **Shropshire Council**

## **Hierarchy of Settlements**

Published: October 2017

## CONTENTS

1.	Executive Summary	2
2.	Introduction Background	6
	Purpose of this Document Structure of the Documents How the Hierarchy Will Be Utilised	6
3.	The Policy Context National Policy Local Policy	7
4.	Methodology Establishing a Methodology Principal of the Methodology Key Stages	8 8
5.	Assessment Stage 1: Identification of Settlements Overview Results Stage 2: Screening of Settlements	9 .9 .9
	OverviewResults Stage 3: Assessment of Screened-In Settlements Introduction Services and Facilities High Speed Broadband Provision Employment Opportunities Public Transport Links Conclusion Results Stage 4: Categorisation of Settlements Overview Results	<ol> <li>10</li> <li>10</li> <li>10</li> <li>10</li> <li>11</li> <li>12</li> <li>12</li> <li>13</li> <li>13</li> <li>14</li> <li>14</li> </ol>

## APPENDICES

Appendix 1.	'Recognisable Named Settlements'	19					
	Population and Dwelling Estimates: 'Recognisable Named						
Settleme	ents'	23					
Introdu	ction	23					
Popula	Population Estimate2						
Dwelling Estimate23							
Appendix 3.	Settlement Function Assessment	34					

## 1. Executive Summary

#### Introduction

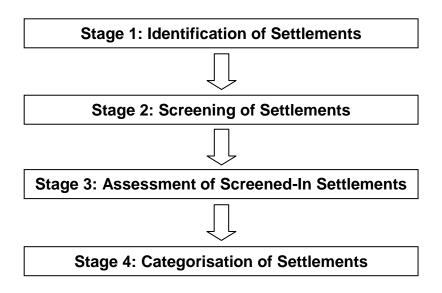
- 1.1. The purpose of this document is to provide a summary and present the conclusions reached in the settlement hierarchy assessment of Shropshire.
- 1.2. The settlement hierarchy will inform decisions on a settlement's potential to accommodate new development. In this way, the settlement hierarchy will support the partial review of the Shropshire Council Development Plan.

#### **Policy Context**

- 1.3. The National Planning Policy Framework (NPPF), sets out the Government's planning policies for England and how these are expected to be applied. The purpose of this settlement hierarchy is to review how settlements in Shropshire function, which will inform decisions on future locations of development. In this way it will provide important information linked to many of the principles of the NPPF.
- 1.4. The Shropshire Council Development Plan consists of the adopted Core Strategy (2011); and adopted Site Allocations and Management of Development (SAMDev) Plan (2015). Shropshire Council has commenced work on the partial review of the Development Plan. This Settlement Hierarchy forms part of the evidence base for this partial review by informing decisions on a settlement's potential to accommodate new development.

#### Methodology

- 1.5. This settlement hierarchy has been produced through an analysis of settlement function. Settlement function involves consideration of:
  - The population and number of households within a settlement; and
  - The extent to which the settlement provides services and facilities; employment opportunities; and public transport links.
- 1.6. In order to assess settlement function, Shropshire Council utilised a four stage assessment methodology. These stages were:



#### Assessment

#### Stage 1: Identification of Settlements

- 1.7. Stage 1 involved the identification of settlements suitable for inclusion within it. Shropshire Council determined to include 'recognisable named settlements' within the assessment.
- 1.8. Around 550 'recognisable named settlements' were identified within this assessment. Whilst this list may not be exhaustive, it identifies a significant proportion of 'recognisable named settlements', and it is considered an appropriate basis for undertaking this assessment. These settlements are listed within Appendix 1 of this document.

#### Stage 2: Screening of Settlements

- 1.9. Stage 2 involved an initial screening of the 'recognisable named settlements' identified for inclusion within the assessment in order to identify those settlements which are unlikely to offer a range of services and facilities; high speed broadband provision; employment opportunities; and public transport links, in order to focus the latter stages of assessment.
- 1.10. For the purpose of this initial screen, a combination of **settlement size** and **self-containment** were utilised. Appendix 2 of this document identifies settlements 'screened-in' and 'screened-out'.

#### Stage 3: Assessment of Screened-In Settlements

- 1.11. Stage 3 involved a review of each of the screened-in settlements, in order to understand how they function. This assessment consisted of a consideration of the range of services and facilities; high speed broadband provision; employment opportunities; and public transport links available within the settlement.
- 1.12. In order to allow comparison; ranking; and categorisation of settlements, a scoring system was utilised. This scoring system attributed points to a settlement, based on the type and level of services and facilities; high speed broadband provision; employment opportunities; and public transport links available. This is summarised within Table 1 below:

Cat	tegory	Description	Function	Total Points
		Decemption	Nursery/Pre-School	6
			Primary School	6
		Services and facilities that people	NHS GP Surgery	6
	Primary	need to use on a regular basis that	Convenience Store	6
	Services	are essential to everyday life.	Post Office*	6
			Petrol Station*	6
			Community Hall	6
			Secondary School	4
			Library	4
Services		Services and facilities that people would expect to be available in larger settlements and are not needed on a day to day basis.	NHS Hospital	4
and Facilities	Secondary		NHS Dentist	4
i donnioo			Chemist/Pharmacy	4
			Supermarket	4
			<ul> <li>Bank/Building Society</li> </ul>	4
			Public House	4
			Place of Worship	4
			Leisure Centre	4
		Children's Playground	4	
			Outdoor Sports Facility	4
			Amenity Green Space	4

#### Table 1: Settlement Function Scoring

Category		Description	Function	<b>Total Points</b>
High Speed Broadband		A settlement is considered to have consistent access to high speed broadband where at least 75% of properties have access to download speeds of over 30mbps.	<ul> <li>Consistent access to high speed broadband</li> </ul>	5
Employment Opportunities		An individual employer which employs 5 or more people in one of the specified sectors**.	<ul> <li>Significant employment opportunity</li> </ul>	7
Public	Active Link	An active main line train station or active bus stop.	Train station or bus stop	5
Transport Links	Regular Link	A regular service offered during peak travel times***.	Regular peak time public transport service	5
			Maximum Score Available:	116

\*In a rural settlement, a post office or petrol station offers multiple functions (e.g. banking, convenience and comparison shopping; and often acts as a community hub), so giving it special local importance in the assessment.

\*\*In summary, Use Class B includes offices; research & development; light industry; general industry; and/or storage and distribution; appropriate A2 financial and professional services; and/or appropriate Sui-Generis comprises commercial and/or industrial activities.

\*\*\*A public transport service is considered to be regular and offered during peak travel times when it runs an outward service between 06.00 and 09.00 and a return service between 15.00 and 18.00, Monday to Friday.

#### Stage 4: Categorisation of Settlements

- 1.13. Stage 4 utilised the outputs of the earlier stages of assessment to rank and categorise settlements by their functionality. Specifically information on the size of the settlement and the points achieved during the assessment of the type and level of services and facilities; employment opportunities; and public transport links available, was used to rank the 'recognisable named settlements' in Shropshire.
- 1.14. The identified categories are described within Table 2:

#### **Table 2: Settlement Categories**

- Strategic centre The largest settlement, both in terms of population and dwellings. The main commercial, cultural and administrative centre for Shropshire, offering a large range of services and facilities; public transport links which operate regularly and widely through peak travel times; numerous significant employment opportunities; and extensive high speed broadband provision. The services and facilities within the settlement also serve a wide hinterland.
- **Principal centres and key centres** These settlements provide a range of services and facilities; benefit from high speed broadband provision; have public transport links operating regularly through peak travel times; and offer significant employment opportunities. The services and facilities within these settlements serve the settlement's resident communities and surrounding rural hinterlands.
- **Community hub settlements** Whilst the exact combination varies, the settlements within this category are considered to provide a combination of services and facilities; public transport links (often operating regularly through peak travel times); significant employment opportunities; and high speed broadband generally considered sufficient to meet the day-to-day needs of their resident communities.

• Other rural settlements – The settlements within this category provide a more limited combination of services and facilities; public transport links (some of which operate regularly through peak travel times); significant employment opportunities; and high speed broadband. Whilst this combination of specific services and facilities; public transport links; high speed

broadband; and significant employment opportunities varies, it is generally considered that resident communities are at least partially reliant upon other settlements (either within this same category, due to the differing offer amongst them; or settlements that are higher in the hierarchy) to meet certain day-to-day needs.

**Settlements within this category will be classified as Countryside.** They may wish to consider whether they would be appropriate for and benefit from 'opting-in' to Community Cluster status in the Local Plan. 'Opting-in' as a Community Cluster will help to maintain or enhance an area's social and economic sustainability by accommodating appropriate sustainable development which can support existing and potentially stimulate additional services; facilities; public transport links; employment opportunities; and high speed broadband.

1.15.	The settlements within	each of these categories are	e summarised within Table 3:
-------	------------------------	------------------------------	------------------------------

		Table 3: Sett	len	nents by Category	/	
Category	Settlement(s)					
Strategic Centre	Shrewsbury					
Principal centres and key centres	<ul> <li>Oswestry</li> <li>Market Drayton</li> <li>Whitchurch</li> <li>Ludlow</li> </ul>		• \ • [ • ( • (	<ul> <li>Bishop's Castle</li> <li>Cleobury Mortimer</li> <li>Church Stretton</li> <li>Church Stretton</li> </ul>		roseley raven Arms ighley/Netherton uch Wenlock
			• 1	Albrighton		
		Settlement		Parish		Place Plan Area
	1	Alveley		Alveley And Romsley	/	Bridgnorth
	2	Baschurch		Baschurch		Shrewsbury
	3	Bayston Hill		Bayston Hill		Shrewsbury
	4	Bicton		Bicton		Shrewsbury
	5	Bomere Heath		Bomere Heath		Shrewsbury Diskards Oceation
	6	Bucknell		Bucknell		Bishop's Castle
	7	Burford		Burford		Ludlow
	8	Chirbury	-	Chirbury with Brompt	ton	Bishop's Castle
	9	Clee Hill/The Knowle	e	Caynham Clive		Ludlow Wem
	10	Clive		Clive		
	12	Clun Cockshutt				Bishop's Castle Ellesmere
	12			Cockshutt-cum-Petton		Much Wenlock
	14	Cressage Ditton Priors		Cressage Ditton Priors		Bridgnorth
	14	Dorrington		Condover		Shrewsbury
	16	Ford		Ford		Shrewsbury
	17	Gobowen		Selattyn and Gobowe	n	Oswestry
	18	Hadnall		Hadnall	511	Wem
	19	Hanwood		Hanwood and Hanwo Bank	bod	Shrewsbury
Community hub settlements	20	Hinstock		Hinstock		Market Drayton
Settlements	21	Hodnet		Hodnet		Market Drayton
	22	Kinnerley		Kinnerley		Oswestry
	23	Llanymynech		Llanymynech and Pa	nt	Oswestry
	24	Minsterley		Minsterley		Minsterley & Pontesbury
	25	Morda		Oswestry Rural		Oswestry
	26	Myddle		Myddle Broughton Ar Harmer Hill	nd	Wem
	27	Nesscliffe		Great Ness		Shrewsbury
	28	Pant		Llanymynech and Pa	nt	Oswestry
	29	Pontesbury		Pontesbury		Minsterley & Pontesbury
	30	Prees		Prees		Whitchurch
	31	Ruyton XI Towns		Ruyton XI Towns		Oswestry
	32	Shawbury		Shawbury		Wem
	33	St Martins/Ifton Hea	th	St Martins		Oswestry
	34	Trefonen		Oswestry Rural		Oswestry
	35	West Felton		West Felton		Oswestry
	36	Weston Phys		Westbury		Shrewsbury
	37	Weston Rhyn		Weston Rhyn		Oswestry
	38 39	Whittington Woore/Irelands Cros	66	Whittington Woore		Oswestry Market Dravton
	40	Woore/Irelands Cros	55	Woore Worthen With Shelve		Market Drayton Bishop's Castle
Other rural settlements in the Countryside	All ot	her 'recognisable nam sified as Countryside		settlements' in Shrops	hire.	These settlements will be as part of a Community

## 2. Introduction

#### Background

- 2.1. Shropshire<sup>1</sup> is a large rural County, covering approximately 320,000 hectares, 98% of which is classed as rural (containing approximately 40% of the population) and 2% as urban (containing approximately 60% of the population). As a result of its size and predominantly rural nature, Shropshire contains a range of settlement types and sizes.
- 2.2. Due to the size and diversity of Shropshire and its settlements, it is considered beneficial to produce a settlement hierarchy. A settlement hierarchy is a way of categorising settlements, based upon an assessment of specific and consistent criteria. This information will in part, inform decisions on locations of development.

#### Purpose of this Document

2.3. This document provides a summary and presents the conclusions reached in the settlement hierarchy assessment of Shropshire.

#### Structure of the Document

- 2.4. This document is structured to reflect the key stage of assessment undertaken in the preparation of the settlement hierarchy. These stages were:
  - Stage 1: Identification of Settlements

Stage 2: Screening of Settlements

Stage 3: Assessment of Screened-In Settlements

Stage 4: Categorisation of Settlements

#### Status of the Document

- 2.5. This document summarises the final methodology and results of the assessment used to determine a settlement hierarchy for Shropshire.
- 2.6. The methodology and approach utilised within this assessment have been informed by public consultation and have been approved by Shropshire Council Cabinet.

#### How the Hierarchy Will Be Utilised

2.7. The settlement hierarchy will inform decisions on a settlement's potential to accommodate new development. In this way, the settlement hierarchy will support the partial review of the Shropshire Council Development Plan.

#### 2.8. Please Note:

The assessment undertaken is solely for the purpose of identifying settlement function in order to inform the development of a settlement hierarchy. It is not intended to represent a comprehensive assessment of all services and facilities; high speed broadband provision; employment opportunities; or public transport links across Shropshire.

The assessment is informed by the availability of services and facilities; high speed broadband provision; employment opportunities; and public transport links at the time the assessment was published.

Whilst the settlement hierarchy is an important technical document, it does not make decisions on whether a settlement is or is not appropriate for development; the levels of development which are appropriate within a settlement; or whether specific sites for development within settlements are available or appropriate.

2.9. The settlement hierarchy ultimately provides information which will be investigated further through the plan-making process.

<sup>&</sup>lt;sup>1</sup>All references to Shropshire within this document exclude the Telford and Wrekin Council area.

## 3. The Policy Context

#### National Policy

- 3.1. The National Planning Policy Framework (NPPF), sets out the Government's planning policies for England and how these are expected to be applied. In this way, it provides a framework for Local Planning Authorities producing Development Plans.
- 3.2. The purpose of this settlement hierarchy is to review how settlements in Shropshire function, which will inform decisions on future locations of development. In this way it will provide important information linked to the following principles of the NPPF:
  - Patterns of growth should be actively managed to make fullest possible use of public transport, walking and cycling and focus significant development in locations which are or can be made sustainable (paragraph 17);
  - In drawing up Local Plans, local planning authorities should recognise town centres as the heart of their communities and pursue policies to support their vitality. They should also define a network and hierarchy of centres that is resilient to anticipated future economic changes (paragraph 23);
  - In rural areas, the retention and development of local services and community facilities in villages, such as local shops, meeting places, sports venues, cultural buildings, public houses and places of worship, should be promoted through local and neighbourhood plans (paragraph 28);
  - In preparing Local Plans, local planning authorities should support a pattern of development which, where reasonable to do so, facilitates the use of sustainable modes of transport, in order to reduce greenhouse gas emissions and reduce congestion (paragraphs 30 and 34);
  - Local planning authorities should boost significantly the supply of housing through the plan making process (paragraph 47). In rural areas, local planning authorities should be responsive to local circumstances and plan housing development to reflect local needs (paragraph 54);
  - Sustainable development should be promoted in rural areas by locating new housing where it will enhance or maintain the vitality of rural communities. For example, where there are groups of smaller settlements, development in one village may support services in a village nearby (paragraph 55);
  - New housing should be discouraged in the open countryside unless there are special circumstances: for example, where it would meet the essential need for a rural worker to live near their place of work; where it would represent the optimal viable use of a heritage asset; where it would re-use redundant buildings; or where it represents exceptional design (paragraph 55).

#### Local Policy

- 3.3. The Shropshire Development Plan consists of the adopted Core Strategy (2011); and adopted Site Allocations and Management of Development (SAMDev) Plan (2015).
- 3.4. The Shropshire Core Strategy (2011) sets out the Council's vision, strategic objectives and broad spatial strategy to guide future development and growth in Shropshire to 2026. The SAMDev Plan (2015) sets out proposals for the use of land and policies to guide future development in order to help to deliver the vision and objectives of the Core Strategy for the period up to 2026.
- 3.5. Shropshire Council has commenced work on the partial review of the Development Plan. This Settlement Hierarchy forms part of the evidence base for this partial review by informing decisions on a settlement's potential to accommodate new development.
- 3.6. In addition, any adopted formal Neighbourhood Plans also form part of the Development Plan.

## 4. Methodology

#### Establishing a Methodology

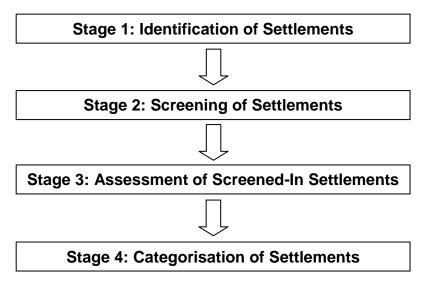
- 4.1. In order to establish an appropriate and robust methodology for undertaking this hierarchy of settlements assessment, an initial draft methodology was established, this was approved for public consultation by Shropshire Council Cabinet on the 18<sup>th</sup> January 2017.
- 4.2. Consultation occurred on the draft methodology between 23<sup>rd</sup> January 2017 and 20<sup>th</sup> March 2017, during which views were sought from a range of stakeholders including statutory consultees; neighbouring authorities; representatives of the development industry; Town and Parish Councils; local groups; and individuals.
- 4.3. In total, 239 consultation responses were received on the draft methodology and were taken into account when amending the document. Of these respondents, the majority (72.80%) indicated that they supported the methodology. Following due consideration of the comments received, a number of minor changes were made to the methodology and are reflected within this document.
- 4.4. This methodology and approach utilised within this assessment was approved by Shropshire Council Cabinet on 18<sup>th</sup> October 2017.

#### Principle of the Methodology

- 4.5. This settlement hierarchy has been produced through an analysis of settlement function. Settlement function involves consideration of:
  - The population and number of households within a settlement; and
  - The extent to which the settlement provides services and facilities; employment opportunities; and public transport links.

#### Key Stages

4.6. In order to assess settlement function, Shropshire Council utilised a four stage assessment methodology. These stages were:



4.7. The results of these stages of assessment have been summarised within this report.

## 5. Assessment

#### Stage 1: Identification of Settlements

#### Overview

- 5.1. The first stage of the assessment involved the identification of those settlements suitable for inclusion within it. Shropshire Council determined to include 'recognisable named settlements' within the assessment.
- 5.2. A 'recognisable named settlement' comprises a group of houses occupied by households from different families. The group becomes a settlement due to the *number and proximity* of the houses in the group. Although a matter of judgment in each case, particularly for settlements where the number is small or where the houses are dispersed, for example strung along a road, it is the *combination* of these two factors that determines whether the dwellings constitute a settlement.
- 5.3. A 'recognisable named settlement' will usually:
  - be named on the Ordnance Survey map;
  - be referred to in a consistent way by local people; and
  - have a place name that is shared by a number of dwellings (although this may not be reflected in the postal address).

#### Results

5.4. Using this methodology, Shropshire Council identified around 550 'recognisable named settlements' in Shropshire. Whilst this list may not be exhaustive, it identifies a significant proportion of 'recognisable named settlements', and it is considered an appropriate basis for undertaking this assessment. These settlements are listed within Appendix 1 of this document.

#### Stage 2: Screening of Settlements

#### Overview

- 5.5. The second stage of the assessment involved an initial screening of the 'recognisable named settlements' identified for inclusion within the assessment.
- 5.6. The purpose of this screening was to identify those settlements which are **unlikely** to offer a range of services and facilities; high speed broadband provision; employment opportunities; and public transport links, in order to focus the latter stages of assessment. For the purpose of this initial screen, a combination of **settlement size** and **self-containment** were utilised. Specifically a two-step methodology was employed to screen-out settlements:

**Step 1:** A size threshold of 100 people or 50 dwellings was applied. Where a settlement was below both of these thresholds, it was assumed that the settlement, in isolation, will have limited potential to offer a range of services and facilities; high speed broadband provision; employment opportunities; and public transport links. Such settlements were therefore screened-out.

**Step 2:** Of the remaining settlements (which were equal to or greater than one of the two size thresholds), the settlement's self-containment was considered. In certain circumstances, where the population or dwellings that made up the settlement were considered to be dispersed over a large area and consequently its centre was unidentifiable, it was again considered that the settlement was unlikely to offer a range of services and facilities; high speed broadband; employment opportunities; and public transport links. Such settlements were therefore again screened-out.

#### Results

- 5.7. Appendix 2 of this document identifies rounded population and dwelling estimates for each of the 'recognisable named settlements' included within the assessment, highlighting those settlements that were screened-in and screened-out at this stage of assessment.
- 5.8. Those settlements which have a population of 100 people or more, and/or 50 or more dwellings, but which were screened-out as a result of Step 2 of this process were:
  - Catherton Common;
  - Haytons Bent/Up Lo Hayton; and
  - Bronygarth/Castle Mill.
- 5.9. The one exception was the inclusion of Elson, which has a population of less than 100 and dwelling count of less than 50, but is currently identified within the SAMDev Plan as a community hub (with Dudleston Heath). Consequently it has been included within the latter stages of the assessment for completeness.

#### Stage 3: Assessment of Screened-In Settlements

#### Introduction

- 5.10. The third stage in the assessment involved a review of each of the screened-in settlements, in order to understand how they function. This assessment consisted of a consideration of the range of services and facilities; high speed broadband provision; employment opportunities; and public transport links available within the settlement.
- 5.11. In order to allow comparison; ranking; and categorisation of settlements, a scoring system was utilised. This scoring system attributed points to a settlement, based on the type and level of services and facilities; high speed broadband provision; employment opportunities; and public transport links available. A brief summary of each criteria and the points attributed is provided below:

#### Services and Facilities

- 5.12. The provision of a range of services and facilities within a settlement<sup>2</sup> supports those living and working within the settlement itself and its surrounding hinterland. It also increases the potential for these communities to access services and facilities using sustainable modes of transport.
- 5.13. A comprehensive list of services and facilities were included within the assessment. These were:
  - Nursery/Pre-School
  - Primary School
  - Secondary School
  - Library
  - NHS Hospital
  - NHS GP Surgery / Primary Care Centre
  - NHS Dentist
  - Chemist/Pharmacy
  - Supermarket
  - Convenience Store

- Post Office
- Bank/Building Society
- Public House
- Petrol Station
- Place of Worship
- Community Hall
- Leisure Centre
- Children's Playground
- Outdoor Sports Facility
- Amenity Green Space

<sup>&</sup>lt;sup>2</sup>Services and facilities are considered to be available within a settlement where they are within a comfortable walking distance of occupiers of the settlement.

- 5.14. For the purpose of scoring services and facilities, 'weighting' was applied to the points awarded, in order to reflect the fact that some services are considered 'necessary to meet resident's day to day needs' whilst others are 'nice to have but not essential'.
- 5.15. Furthermore, in recognition of the increased capacity and resilience offered where there is more than one provider of the same service or facility within a settlement, additional points were awarded in circumstances where there were two or more of the same service or facility available within a settlement.
- 5.16. The 'weighted' scoring can therefore be summarised as follows:

				Points	
Category	Description	Services and Facilities	Service / Facility Provided	Multiple Provision	Total
		Nursery/Pre-School	4	2	6
	Services and	Primary School	4	2	6
Brimony	facilities that people need to use on a	NHS GP Surgery	4	2	6
Primary Services	regular basis that	Convenience Store	4	2	6
Oct vices	are essential to	<ul> <li>Post Office*</li> </ul>	4	2	6
	everyday life.	<ul> <li>Petrol Station*</li> </ul>	4	2	6
		Community Hall	4	2	6
	Services and facilities that people would expect to be	<ul> <li>Secondary School</li> </ul>	3	1	4
		Library	3	1	4
		<ul> <li>NHS Hospital</li> </ul>	3	1	4
		NHS Dentist	3	1	4
		<ul> <li>Chemist/Pharmacy</li> </ul>	3	1	4
Secondary		<ul> <li>Supermarket</li> </ul>	3	1	4
Secondary Services	available in larger	<ul> <li>Bank/Building Society</li> </ul>	3	1	4
Jei vices	settlements and are	Public House	3	1	4
	not needed on a day	Place of Worship	3	1	4
	to day basis.	Leisure Centre	3	1	4
		Children's Playground	3	1	4
		Outdoor Sports Facility	3	1	4
		Amenity Green Space	3	1	4
		Total Score Available:	67	27	94

#### Table 4: Scoring of Services and Facilities

\*In a rural settlement, a post office or petrol station offers multiple functions (e.g. banking, convenience and comparison shopping; and often acts as a community hub), so giving it special local importance in the assessment.

#### High Speed Broadband Provision

- 5.17. The ability to access high speed broadband, with download speeds of over 30mbps (megabytes per second), is increasingly recognised as a key infrastructure requirement for both households and businesses. In recognition of this, where a settlement had consistent access to high speed broadband it was awarded **5 points**.
- 5.18. Shropshire Council has an aspiration to increase access to high speed broadband. Reflecting this aspiration significant investment has been made to improve and extend high speed broadband accessibility. However this assessment, similar to other services and facilities, is based on provision at the time that it was undertaken.
- 5.19. A settlement is considered to have consistent access to high speed broadband where at least 75% of properties have access to download speeds of over 30mbps.

#### **Employment Opportunities**

- 5.20. The provision of significant employment opportunities within a settlement is important, as it provides people with the opportunity to live and work in the same area. It also provides an indication of whether the settlement is currently able to support a significant employment opportunity and is currently attractive to employers.
- 5.21. Whilst Shropshire Council recognises that every settlement within Shropshire has one or more employers, they do not all necessarily have a significant employment opportunity.
- 5.22. In order to provide a consistent basis for assessment and comparison, a significant employment opportunity for the purpose of this assessment, is considered to be an individual employer which employs 5 or more people<sup>3</sup> in one of the following sectors:
  - Use Class B offices; research and development; light industry; general industry; and/or storage and distribution;
  - Appropriate A2 financial and professional services; and/or
  - Appropriate Sui-Generis (commercial and/or industrial activities) employment opportunities.
- 5.23. Where such significant employment opportunities were available, **5 points** were awarded to the settlement. Where a settlement had two or more employers that met this criteria a further **2 points** were awarded to the settlement.
- 5.24. Information on employers was primarily taken from the Mint Database. This is a comprehensive database of company information, maintained by Bureau Van Dijk. This was augmented by further assessment work undertaken by Shropshire Council Officers.

#### Public Transport Links

- 5.25. Good public transport links within a settlement provide a community with the opportunity to utilise public transport when travelling for work; leisure; and to gain access to services and facilities that are not available within the settlement itself. This is particularly true in situations where there is a regular service offered during peak travel times.
- 5.26. Reflecting this, where a settlement had a main line railway station or bus station/stop (with an active service)<sup>4</sup>, it was awarded **5 points**.
- 5.27. If the rail or bus services offered were regular, during peak travel times, the settlement was awarded a further **5 points**. A service is considered regular and offered during peak travel times when it runs an outward service between 06.00 and 09.00, and a return service between 15.00 and 18.00, Monday-Friday.

<sup>&</sup>lt;sup>3</sup>This threshold is considered appropriate as in order for a company to employ 5 individuals it must have substantial premises and have made a commitment to a particular location. A significant employment opportunity is considered to be available within a settlement where they are within a comfortable walking distance of occupiers of the settlement.

<sup>&</sup>lt;sup>4</sup>A main line railway station or bus station/stop is considered to be available within a settlement where they are within a comfortable walking distance of occupiers of the settlement.

#### Conclusion

- 5.28. Using this methodology, the maximum score a settlement could achieve was 116 and the minimum score was 0.
- 5.29. This is summarised within Table 5:

Cate	Total Points			
Category		Description	Function	6
			<ul><li>Nursery/Pre-School</li><li>Primary School</li></ul>	6
		Services and facilities that	NHS GP Surgery	6
	Primary	people need to use on a	Convenience Store	6
	Services	regular basis that are essential	Post Office*	6
		to everyday life.	Post Office     Petrol Station*	6
			Community Hall	6
			<ul> <li>Secondary School</li> </ul>	4
				4
Services			Library	4
and			<ul><li>NHS Hospital</li><li>NHS Dentist</li></ul>	4
Facilities			Chemist/Pharmacy	4
		Services and facilities that people would expect to be available in larger settlements and are not needed on a day to day basis.	<ul> <li>Supermarket</li> </ul>	4
	Secondary Services			4
			<ul> <li>Bank/Building Society</li> <li>Public House</li> </ul>	4
			<ul> <li>Place of Worship</li> </ul>	4
			Leisure Centre	4
			Children's Playground	4
			Outdoor Sports Facility	4
			Amenity Green Space	4
High Speed Broadband		A settlement is considered to have consistent access to high speed broadband where at least 75% of properties have access to download speeds of over 30mbps.	<ul> <li>Consistent access to high speed broadband</li> </ul>	5
•	oyment tunities	An individual employer which employs 5 or more people in one of the specified sectors**.	<ul> <li>Significant employment opportunity</li> </ul>	7
Public Transport	Active Link	An active main line train station or active bus stop.	<ul> <li>Train station or bus stop</li> </ul>	5
Links	Regular Link	A regular service offered during peak travel times***.	Regular peak time     public transport service	5
	aximum Score Available:	116		

#### **Table 5: Settlement Function Scoring**

\*In a rural settlement, a post office or petrol station offers multiple functions (e.g. banking, convenience and comparison shopping; and often acts as a community hub), so giving it special local importance in the assessment. \*\*In summary, Use Class B includes offices; research & development; light industry; general industry; and/or storage and distribution; appropriate A2 financial and professional services; and/or appropriate Sui-Generis comprises commercial and/or industrial activities.

\*\*\*A public transport service is considered to be regular and offered during peak travel times when it runs an outward service between 06.00 and 09.00 and a return service between 15.00 and 18.00, Monday to Friday.

#### Results

5.30. Appendix 3 of this document provides a summary of the assessment undertaken and the points attained by each settlement<sup>5</sup>.

<sup>&</sup>lt;sup>5</sup>Information up to date at the base date of the assessment (31/03/2017)

#### Stage 4: Categorisation of Settlements

#### Overview

- 5.31. The fourth stage of the assessment utilised the outputs of the earlier stages of assessment in order to rank and categorise settlements by their functionality.
- 5.32. Specifically, information on the size of the settlement and the points achieved during the assessment of the type and level of services and facilities; employment opportunities; and public transport links available, was used to rank the 'recognisable named settlements' in Shropshire.
- 5.33. Shropshire Council officers then used this information to identify similarities and groupings of settlements, which in turn informed decisions on specific categories of settlement.
- 5.34. The specific categories identified and a general description of their characteristics are provided within Table 6:

#### **Table 6: Settlement Categories**

- **Strategic centre** The largest settlement, both in terms of population and dwellings. The main commercial, cultural and administrative centre for Shropshire, offering a large range of services and facilities; public transport links which operate regularly and widely through peak travel times; numerous significant employment opportunities; and extensive high speed broadband provision. The services and facilities within the settlement also serve a wide hinterland.
- **Principal centres and key centres** These settlements provide a range of services and facilities; benefit from high speed broadband provision; have public transport links operating regularly through peak travel times; and offer significant employment opportunities. The services and facilities within these settlements serve the settlement's resident communities and surrounding rural hinterlands.
- Community hub settlements Whilst the exact combination varies, the settlements within this category are considered to provide a combination of services and facilities; public transport links (often operating regularly through peak travel times); significant employment opportunities; and high speed broadband generally considered sufficient to meet the day-to-day needs of their resident communities.
- Other rural settlements The settlements within this category provide a more limited combination of services and facilities; public transport links (some of which operate regularly through peak travel times); significant employment opportunities; and high speed broadband.

Whilst this combination of specific services and facilities; public transport links; high speed broadband; and significant employment opportunities varies, it is generally considered that resident communities are at least partially reliant upon other settlements (either within this same category, due to the differing offer amongst them; or settlements that are higher in the hierarchy) to meet certain day-to-day needs.

**Settlements within this category will be classified as Countryside.** They may wish to consider whether they would be appropriate for and benefit from 'opting-in' to Community Cluster status in the Local Plan. 'Opting-in' as a Community Cluster will help to maintain or enhance an area's social and economic sustainability by accommodating appropriate sustainable development which can support existing and potentially stimulate additional services; facilities; public transport links; employment opportunities; and high speed broadband.

#### Results

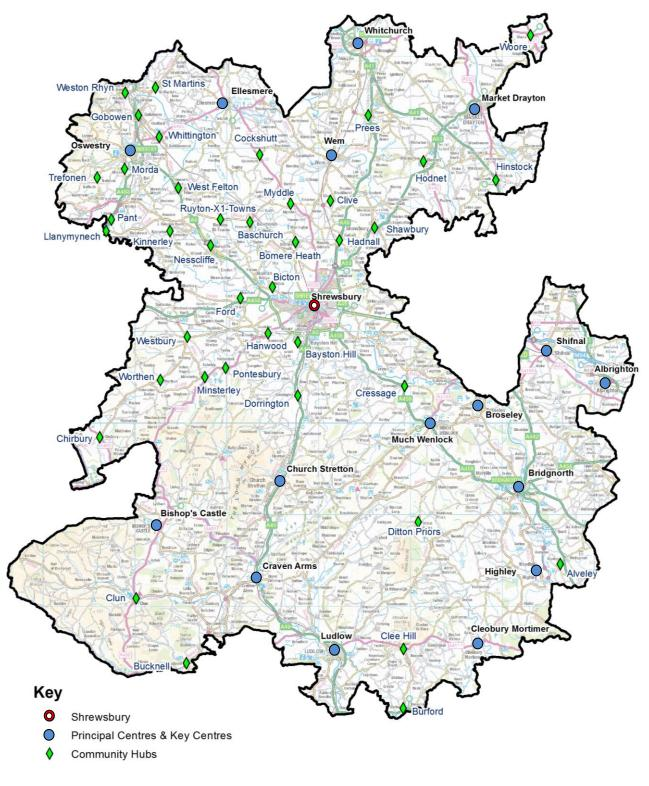
5.35. The settlements within each of these categories are as follows:

0-1		Table 7: Sett	ien	nents by Category	/	
Category	Settlement(s)					
Strategic Centre	Shrewsbury					
Principal centres and key centres	• Os • Ma • Wł	<ul> <li>Market Drayton</li> <li>Whitchurch</li> <li>Ludlow</li> <li>Bishop's Castle</li> <li>Cleobury Mortimer</li> <li>Church Stretton</li> <li>Much</li> </ul>		roseley raven Arms ighley/Netherton uch Wenlock		
			• 1			
		Settlement		Parish		Place Plan Area
	1	Alveley		Alveley And Romsley	/	Bridgnorth
	2	Baschurch		Baschurch		Shrewsbury
	3	Bayston Hill		Bayston Hill		Shrewsbury
	4	Bicton		Bicton		Shrewsbury
	5	Bomere Heath		Bomere Heath		Shrewsbury
	6	Bucknell		Bucknell		Bishop's Castle
	7	Burford		Burford		Ludlow
	8	Chirbury		Chirbury with Brompt	on	Bishop's Castle
	9	Clee Hill/The Knowle	Э	Caynham		Ludlow
	10	Clive		Clive		Wem
	11	Clun		Clun		Bishop's Castle
	12	Cockshutt		Cockshutt-cum-Petto	n	Ellesmere
	13	Cressage		Cressage		Much Wenlock
	14	Ditton Priors		Ditton Priors		Bridgnorth
	15	Dorrington		Condover		Shrewsbury
	16	Ford		Ford		Shrewsbury
	17	Gobowen Hadnall		Selattyn and Gobowe Hadnall	en	Oswestry Wem
	<u>18</u> 19	Hanwood		Hanwood and Hanwo Bank	bod	Shrewsbury
Community hub	20	Hinstock		Hinstock		Market Drayton
settlements	20	Hodnet		Hodnet		Market Drayton
	21	Kinnerley		Kinnerley		Oswestry
	23	Llanymynech		Llanymynech and Pa	nt	Oswestry
	23	Minsterley		Minsterley		Minsterley & Pontesbury
	25	Morda		Oswestry Rural		Oswestry
	26	Myddle		Myddle Broughton Ar Harmer Hill	nd	Wem
	27	Nesscliffe		Great Ness		Shrewsbury
	28	Pant		Llanymynech and Pa	nt	Oswestry
	29	Pontesbury		Pontesbury		Minsterley & Pontesbury
	30	Prees		Prees		Whitchurch
	31	Ruyton XI Towns		Ruyton XI Towns		Oswestry
	32	Shawbury		Shawbury		Wem
	33	St Martins/Ifton Hea	th	St Martins		Oswestry
	34	Trefonen		Oswestry Rural		Oswestry
	35	West Felton		West Felton		Oswestry
	36	Westbury		Westbury		Shrewsbury
	37	Weston Rhyn		Weston Rhyn		Oswestry
	38	Whittington		Whittington		Oswestry
	39	Woore/Irelands Cros	ss	Woore		Market Drayton
	40	Worthen		Worthen With Shelve		Bishop's Castle
Other rural settlements in the Countryside	All ot	her 'recognisable nam sified as Countryside		settlements' in Shrops	hire.	Bishop's Castle These settlements will be as part of a Community

#### Table 7: Settlements by Category

5.36. The locations of the strategic centre; principal and key centres; and community hubs are depicted on the following map:

Figure 1: Map showing the location of the Strategic Centre; Principal and Key Centres; and Community Hubs



#### Thresholds

- 5.37. As specified above, the specific thresholds for each category of settlement were identified by Shropshire Council Officers, applying their professional judgement, following the completion of the assessment of the services and facilities; public transport links; broadband provision; and employment opportunities available within settlements. The decisions were informed by a consideration of the similarities and differences between settlements, having regard to their size, role and function as identified during this assessment.
- 5.38. The threshold for the Strategic Centre is considered appropriate as:
  - There is a 6 point gap separating the strategic centre (Shrewsbury) and all other settlements in Shropshire.
  - The strategic centre (Shrewsbury) was the only settlement to achieve the maximum score available within the assessment, due to its significant range of services and facilities; regular public transport links; high speed broadband; and multiple, significant employment opportunities.
  - Uniquely, services and facilities; public transport links; and employment opportunities within the strategic centre (Shrewsbury) serve most of Shropshire.
- 5.39. The lower threshold for principal/key centres and the upper threshold identified for community hubs is considered appropriate as:
  - There is a three point gap separating the lowest scoring principal/key centre settlement and the highest scoring community hub settlement.
  - Principal/key centres are considered to serve a significant wider rural hinterland, due to their location and the range of services and facilities; regular public transport links; and/or employment opportunities available. Whereas those settlements that are identified as community hubs are considered to serve a more limited rural hinterland due to their proximity to settlements higher in the hierarchy and/or the smaller range of services and facilities; public transport links; and/or employment opportunities.
  - Principal/key centres are well dispersed throughout Shropshire, with reasonable rural hinterlands between them and the strategic centre and other principal/key centres. Some community hubs, particularly some of the higher scoring community hubs are satellites to larger settlements classified as either a strategic or principal/key centre.
  - Principal/key centres need to offer a large range (at least 13) of services and facilities; a regular public transport service; high speed broadband; and multiple significant employment opportunities. In circumstances where there is no regular public transport service; and/or high speed broadband; and/or multiple significant employment opportunities, a larger range of services and facilities would be necessary to compensate to enable a settlement to achieve the specified point's threshold.
- 5.40. The lower threshold identified for community hubs is considered appropriate as:
  - There is a three point gap between the last community hub settlement and the first other rural settlement.
  - Settlements identified as community hubs are generally considered to offer sufficient services and facilities to meet the day-to-day needs of their resident communities. Whereas settlements classified as 'other rural settlement' are likely to have at least a partial reliance upon other settlements to meet certain day-to-day needs.

 In order to achieve this threshold a settlement needs to offer a good range (at least 5) of services and facilities; a regular public transport service; high speed broadband; and multiple significant employment opportunities. In circumstances where there is no regular public transport service; and/or high speed broadband; and/or multiple significant employment opportunities, a larger range of services and facilities would be necessary to compensate to enable a settlement to achieve the specified point's threshold.

## Appendix 1. Recognisable Named Settlements'

A1.1. Table 8 provides a list of the identified recognisable named settlements in Shropshire, sorted alphabetically:

Settlements						
Abdon	Berrington	Button Bridge				
Ackleton	Berwick	Button Oak				
Acton Burnell	Besom Woods/Wheathill	Callaughton				
Acton Round	Bettws-Y-Crwyn	Calverhall				
Acton Scott	Bicton	Cardeston				
Adderley	Billingsley	Cardington				
Alberbury	Bings Heath	Castle Pulverbatch				
Albrighton	Binweston	Catherton Common				
Albrighton (Pimhill)	Bishop's Castle	Caynham				
Aldon	Bitterley	Cefn Blodwel				
All Stretton	Black Hole	Cefn Einion				
Allfordgreen	Bletchley	Chapel Lawn				
Alveley	Bomere Heath	Chavel				
Angel Bank/Farden	Boningale	Chelmarsh				
Annscroft	Boraston	Cheney Longville				
Arscott	Bouldon	Chesterton				
Ash Magna/Ash Parva	Boulton	Cheswardine				
Ashford Bowdler	Bourton	Chetton				
Ashford Carbonell	Bourton Westwood	Childs Ercall				
Asterley	Brandhill	Chipnall				
Asterton	Breadon Heath	Chirbury				
Astley	Bridgnorth	Chirk Bank/Gledrid				
Astley Abbots	Broad Oak/Six Ashes	Chorley				
Aston	Brockton (Lydbury North Parish)	Church Preen				
Aston Botterell	Brockton (Shipton Parish)	Church Pulverbatch				
Aston Eyre	Brockton (Sutton Maddock Parish)	Church Stretton				
Aston Munslow	Brockton (Worthen With Shelve Parish)	Claverley				
Aston Pigott	Bromdon	Clee Hill/The Knowle				
Aston Rogers	Bromfield	Clee St Margaret				
Aston-On-Clun	Bromlow	Cleedownton				
Atcham	Brompton	Cleestanton				
Babbinswood	Broncroft	Cleeton St Mary				
Badger	Bronygarth/Castle Mill	Cleobury Mortimer				
Bagginswood	Broome	Cleobury North				
Bagley	Broseley	Clive				
Barkers Green	Broughall	Clun				
Barrow	Brown Heath	Clunbury				
Baschurch	Bryn	Clungunford/Abcot				
Bayston Hill	Bryn Melyn	Clunton				
Beambridge/Aston Mill	Bucknell	Cockshutford				
Beckbury	Buildwas	Cockshutt				
Beckjay	Burford	Coed-Y-Go				
Bedlam	Burlton	Colebatch				
Bedstone	Burwarton	Colemere				
Bentlawnt	Bushmoor/Leamoor Common	Colemore Green				

Settlements							
Condover	Eyton	Hilton					
Coppice Gate	Eyton On Severn	Hindford					
Coreley	Farley	Hinstock					
Corfton/Corfton Bache/Bache Mill	Farlow	Hinton					
Cosford/Donington	Faulsgreen	Hints					
Cound/Upper Cound	Felhampton	Hodnet					
Coundmoor/Evenwood Common	Felton Butler	Holdgate					
Crackley Bank	Fenn Green	Hollinwood					
Craven Arms	Fitz	Homer					
Cressage	Ford	Hookagate					
Crickheath	Ford Heath	Норе					
Croesaubach	Forton Heath/Mytton	Hope Bagot					
Cross Houses	Four Crosses	Hope Bowdler					
Cross Lane Head	Frodesley	Норезау					
Crows Nest	Garmston	Hopesgate					
Cruckmeole	Glazeley	Hopton Bank					
Cruckton	Gleedon Hill	Hopton Cangeford					
Culmington	Glynmorlas/Rhyn	Hopton Castle					
Darliston	Gobowen/Rhewl	Hopton Heath					
Deuxhill	Grafton	Hopton Wafers					
Dhustone	Gravels (including Gravels Bank)	Hopton/Valeswood					
Diddlebury	Great Ness	Horderley					
Ditton Priors	Great Wytheford	Hordley					
Dobsons Bridge/Roving Bridge	Great/Little Sutton	Horsebridge					
Doddington	Greete	Howle					
Dolgoch	Grimpo	Hughley					
Donnington/Charlton Hill	Grindle	Hungerford/Broadstone					
Dorrington	Grindley Brook	Ightfield					
Dovaston	Grinshill	Jackfield					
Dovaston (Bank)	Habberley	Kemberton					
· ·							
Draycott	Hadnall	Kempton					
Dudleston	Halfway House	Kenley					
Dudleston Heath/Gadlas	Halston/Plealey Road	Kinlet					
Eardington	Hampton Loade	Kinnerley					
Eardiston	Hanwood	Kinton					
East Wall	Hanwood Bank	Knockin					
Easthope	Harley	Knockin Heath					
Eaton Constantine	Harmer Hill	Knowbury					
Eaton Upon Tern	Hatton	Lea					
Edge	Haughton (Upton Magna)	Lea Cross					
Edgebolton/Moretonmill	Haughton (West Felton)	Leaton					
Edgerley	Haytons Bent/Up Lo Hayton	Lee					
Edgton/Basford	Heath	Lee Brockhurst					
Edstaston	Heath Common	Leebotwood					
Ellesmere Urban	Heath Hill	Leigh					
Elson	Heathton	Leighton					
Enchmarsh	Hemford	Lilyhurst					
English Frankton	High Hatton	Little Brampton					
Ensdon	Highley/Netherton	Little Brockton					
Exfords Green/Lower Common	Hill Houses	Little Ness					

	Settlements			
Little Stretton	Morda	Pitchford		
Little Worthen	More	Plaish		
Llanfair Waterdine	Moreton Corbet	Platt Lane		
Llanyblodwel	Moreton Say	Plealey		
Llanymynech	Morton/Morton Common	Ploxgreen		
Llynclys	Morville	Pont Faen		
Lockleywood	Much Wenlock	Pontesbury		
Long Meadow End	Muckley	Pontesbury Hill		
Longden	Muckley Cross	Pontesford		
Longden Common	Munslow	Porthywaen		
Longford	Myddle	Posenhall		
Longnor	Nantmawr	Prees		
Longslow	Nash	Prees Green		
Longville In The Dale	Neen Savage	Prees Heath		
Longwood	Neen Sollars	Prees Higher Heath		
Loppington	Neenton	Prees Lower Heath		
Lordstone	Nesscliffe	Preston		
Loughton	Netchwood Common	Preston Brockhurst		
Lower Frankton	New Marton	Preston Gubbals		
Lower Hordley/Bagley Marsh	Newbanks	Preston Montford		
Ludlow	Newcastle	Priest Weston		
Lydbury North	Newtown	Priors Halton		
Lydham	Noneley/Commonwood/Ruewood	Purslow		
Lyneal	Norbury	Quatford		
Lyth Bank/Lyth Hill	Nordley	Quatt		
Maesbrook/Maesbrook Green	Nordley Common	Queens Head		
Maesbury	Northwood	Quina Brook		
Maesbury Marsh	Norton	RAF Tern Hill		
Mainstone	Norton In Hales	Ratlinghope		
Marchamley	Nox	Rednal		
Market Drayton	Obley	Rhoswiel		
Marshbrook	Oldbury	Rhyd-y-Croesau		
Marton	Ollerton	Richards Castle/Batchcott		
Marton	Onibury	Romsley		
Melverley	Oreton	Rorrington		
Melverley Green	Oswestry	Rosehill		
Merrington	Overton	Roughton		
Middle/Lower Hengoed	Pant Glas	Round Oak		
Middlehope Middleton	Pant Park Hall	Rowley Rowton		
Middleton Priors				
Middleton Scriven	Peaton Peatonstrand	Ruckley/Langley		
		Rudge		
Middleton/Aston Square	Pennerley/The Bog/Tankerville Pentervin	Rudge Heath		
Mill Green		Rushbury/Roman Bank		
Milson	Pentre	Rushton		
Minsterley	Pentreheyling	Ruyton XI Towns		
Minton	Peplow	Ryton		
Monkhopton	Petton	Ryton (Condover)		
Montford	Picklescott	Sansaw Heath		
Montford Bridge	Pipegate	Seifton		

Settlements				
Selattyn Tern Hill Weston (Stowe)				
Shawbury	Ternhill	Weston And Wixhill		
Sheinton	Tetchill	Weston Heath		
Shelderton	The Down	Weston Heath (Sherrifhales)		
Shelve	The Hobbins	Weston Lullingfields		
Shepherds Lane/Calcott	The Hope	Weston Rhyn		
Sheriffhales	The Sheet	Weston Wharf/Weston Common		
Shifnal	The Smithies	Whitchurch Urban		
Shipley	The Wern	Whitcot		
Shipton	Ticklerton	Whitcot Keysett		
Shorthill	Tilley	Whitemere		
Shrawardine	Tilstock	Whittingslow		
Shrewsbury	Tong	Whittington		
Sibdon Carwood	Tong Norton	Whitton		
Sidbury	Treflach	Whittytree/Duxmoor		
Siefton	Trefonen	Whixall		
Siefton Bache	Tuckhill	Wilcott		
Silvington	Tugford	Wistanstow		
Snailbeach	Twitchen (Three Ashes)	Wistanswick/Crickmery		
Snitton	Tyrley	Withington		
Soudley	Uffington	Wollaston		
Soudley (Great)	Upper Affcot	Wollerton		
Spurtree/Hammerhill	Upper Astley	Woodseaves		
St Martins Moor	Upper Hengoed	Woofferton		
St Martins/Ifton Heath	Uppington	Woolstaston		
Stableford	Upton Cressett	Woolstaston Woolston (Oswestry Parish)		
Stanley Green	Upton Magna	Woolston (Wistanstow Parish)		
Stanmore Camp	Vennington	Woore/Irelands Cross		
Stanton Lacy	Vernolds Common	Wooton		
Stanton Long	Vron Gate	Worfield		
	Walcot	Worthen		
Stanton Upon Hine Heath Stanwardine in the Fields		Wotherton		
	Walford Heath/Oldwood Walkmill	Wrentnall		
Stapleton Common				
Stapleton Common	Wall Under Heywood	Wroxeter		
Stiperstones/Perkins Beach	Wallbank	Wyken		
Stockton Stockton	Walton (Onibury)	Wykey		
Stoke Heath	Waterloo	Yeaton		
Stoke St Milborough	Wattlesborough Heath	Yockleton		
Stoke Upon Tern	Weirbrook	Yorton		
Stokesay Store on Streetter	Welsh Frankton/Perthy			
Stoney Stretton	Welshampton			
Stottesdon	Welshend			
Stowe	Wem Urban			
Street Dinas	Wentnor			
Strefford	Wern Ddu			
Stretford Bridge	West Felton			
Stretton Westwood	Westbury			
Sutton	Westhope			
Sutton Maddock	Westley			
Sweeney Mountain/Nant-Y-Caws	Weston			

## Appendix 2. Population and Dwelling Estimates: 'Recognisable Named Settlements'

#### Introduction

A2.1. Table 9 provides a population and dwelling estimate for each of the identified recognisable named settlements in Shropshire, sorted alphabetically.

#### Population Estimate

- A2.2. Wherever possible, population estimates have been prepared using the 2011 Census data for Built-up Areas (BUA) and Shropshire Council Housing Completions data from 1st April 2011 to 31st March 2016 - a population estimate has been derived from the new housing completions by applying an average household size factor.
- A2.3. In circumstances where the BUA covers more than one settlement (St Martins and Pant); excludes a significant element of a settlement (Hodnet); or where 2011 Census information is not available, population estimates have been prepared by the Shropshire Council Commissioning Support Team, based on the 2015 Mid-Year Estimates by Lower Level Super Output Areas (LLSOA) prepared by Office for National Statistics © Crown Copyright 2016<sup>6</sup>.
- A2.4. Where a settlement population is less than 20, the specific numbers have not been specified.

#### Dwelling Estimate

- A2.5. Wherever possible, dwelling estimates have been prepared using the 2011 Census data for BUA and Shropshire Council Housing Completions data from 1st April 2011 to 31st March 2016.
- A2.6. In circumstances where the BUA covers more than one settlement (St Martins and Pant); excludes a significant element of a settlement (Hodnet); or where 2011 Census information is not available, Shropshire Council Commissioning Support Team have used residential address points sourced from the Ordnance Survey (OS) Address Base Product (2016) to estimate the number of dwellings.
- A2.7. Where a settlement population is less than 10, the exact numbers have not been specified.

## Table 9: Population and Dwelling Estimates for 'Recognisable NamedSettlements' in Shropshire

Key - Settlement Size

Settlement Screened-In
Settlement Screened-Out

Settlement	Settlement Population Estimate	Dwelling Estimate
Abdon	<20	<10
Ackleton	272	116
Acton Burnell	594	104
Acton Round	27	11

<sup>&</sup>lt;sup>6</sup>A precautionary approach was utilised when identifying the settlement assessment area for calculating populations and households. Consequently where there was a level of uncertainty about the extent of a settlement (such as within associated smaller dwelling groupings and the rural fringe), population and households were included rather than excluded.

Settlement	Settlement Population Estimate	Dwelling Estimate
Acton Scott	24	10
Adderley	220	90
Alberbury	109	45
Albrighton	4,870	2,205
Albrighton (Pimhill)	34	15
Aldon	<20	<10
All Stretton	310	150
Allfordgreen	44	17
Alveley	1,583	718
Angel Bank/Farden	234	98
Annscroft	220	93
Arscott	71	29
Ash Magna/Ash Parva	160	66
Ashford Bowdler	45	20
Ashford Carbonell	326	180
Asterley	110	45
Asterton	22	10
Astley	111	50
Astley Abbots	80	33
Aston	65	26
Aston Botterell	30	12
Aston Eyre	41	17
Aston Munslow	110	51
Aston Pigott	35	15
Aston Rogers	44	19
Aston-On-Clun	222	100
Atcham	126	57
Babbinswood	164	73
Badger	100	43
Bagginswood	<20	<5
Bagley	76	26
Barkers Green	50	20
Barrow	<20	<10
Baschurch	1,705	686
Bayston Hill	5,156	2,204
Beambridge/Aston Mill	32	15
Beckbury	224	97
Beckjay	<20	<5
Bedlam	81	34
Bedstone	60	27
Bentlawnt	89	37
Berrington	60	27
Berwick	47	21 19
Besom Woods/Wheathill	45	
Bettws-Y-Crwyn	<20	<10
Bicton	338	128
Billingsley	134	58
Bings Heath	60	26
Binweston	<20	<10
Bishop's Castle	1,970	930
Bitterley Block Liele	103	43
Black Hole	<20	<5
Bletchley	44	18
Bomere Heath	1,302	592
Boningale	46	22
Boraston	35	15
Bouldon	32	15
Boulton	<20	<5

Settlement	Settlement Population Estimate	Dwelling Estimate
Bourton	75	36
Bourton Westwood	<20	<10
Brandhill	22	11
Breadon Heath	36	17
Bridgnorth	13,028	6,189
Broad Oak/Six Ashes	42	18
Brockton (Lydbury North Parish)	49	23
Brockton (Shipton Parish)	71	34
Brockton (Sutton Maddock Parish)	58	25
Brockton (Worthen With Shelve Parish)	292	126
Bromdon	<20	<5
Bromileid	74	35
Bromlow	59	25
Brompton	21	<10
Broncroft	<20	<5
Bronygarth/Castle Mill	107	39
Broome	102	46
Broseley	5,372	2,416
Broughall	56	23
Brown Heath	22	<10
Bryn	<20	<10
Bryn Melyn	<20	<5
Bucknell	722	368
Buildwas	144	65
Burford	1,202	517
Burlton	112	45
Burwarton	111	44
Bushmoor/Leamoor Common	84	38
Button Bridge	51	21
Button Oak	85	35
Callaughton	36	17
Calverhall	159	65
Cardeston	41	17
Cardington	119	52
Castle Pulverbatch	123	52
Catherton Common	122	52
Caynham	150	67
Cefn Blodwel	<20	<10
Cefn Einion	21	10
Chapel Lawn	29	14
Chavel	44	18
Chelmarsh	250	108
Cheney Longville	36	16
Chesterton	61	26
Cheswardine	718	298
Chetton	67	29
Childs Ercall	432	183
Chipnall	108	43
Chirbury	213	92
Chirk Bank/Gledrid	565	265
Chorley	129	53
Church Preen	41	18
Church Pulverbatch	40	17
Church Stretton	3,936	1,987
Claverley	559	242
Clee Hill/The Knowle	916	403
Clee St Margaret	88	41
Cleedownton	<20	<5

Settlement	Settlement Population Estimate	Dwelling Estimate
Cleestanton	<20	<5
Cleeton St Mary	52	22
Cleobury Mortimer	3,049	1,306
Cleobury North	30	12
Clive	537	237
Clun	687	393
Clunbury	92	43
Clungunford/Abcot	195	88
Clunton	120	56
Cockshutford	28	13
Cockshutt	859	350
Coed-Y-Go	63	26
Colebatch	66	31
Colemere	79	27
Colemore Green	44	18
Condover	740	318
Coppice Gate	46	19
Coreley	31	13
Corfton/Corfton Bache/Bache Mill	67	31
Cosford/Donington	1,752	423
Cound/Upper Cound	168	56
Coundmoor/Evenwood Common	102	34
Crackley Bank	42	20
Craven Arms	2,607	1,210
Cressage	719	336
Crickheath	63	26
Croesaubach	26	11
Cross Houses	727	328
Cross Lane Head	63	26
Crows Nest	41	17
Cruckmeole	51	21
Cruckton	88	36
Culmington	129	61
Darliston	40	18
Deuxhill	<20	<10
Dhustone	90	38
Diddlebury	177	82
Ditton Priors	831	342
Dobsons Bridge/Roving Bridge	66	28
Doddington	263	112
Dolgoch	<20	<5
Donnington/Charlton Hill	31	14
Dorrington	618	291
Dovaston	33	14
Dovaston (Bank)	28	12
Draycott	45	19
Dudleston	29	13
Dudleston Heath/Gadlas	461	205
Eardington	530	247
Eardiston	40	15
East Wall	39	16
Easthope	61	29
Eaton Constantine	135	61
Eaton Upon Tern	110	45
Edge	20	<10
Edgebolton/Moretonmill	177	55
Edgerley	54	23
Edgton/Basford	69	32
		-

Settlement	Settlement Population Estimate	Dwelling Estimate
Edstaston	45	19
Ellesmere Urban	4,188	1,930
Elson	79	35
Enchmarsh	23	10
English Frankton	23	<10
Ensdon	<20	<10
Exfords Green/Lower Common	26	11
Evton	<20	<10
Eyton On Severn	<20	<10
Farley Forlow	23	10
Fallow	<20	<10
Faulsgreen Felhampton	106	48
Felhampton	27	12
Felton Butler	26	10
Fenn Green	50	22
Fitz	31	14
Ford	699	307
Ford Heath	51	21
Forton Heath/Mytton	138	61
Four Crosses	<20	<5
Frodesley	120	40
Garmston	69	31
Olazeley	30	13
Gleedon Hill	<20	<10
Glynmorlas/Rhyn	37	27
Gobowen/Rhewl	3,376	1,361
Grafton	108	48
Gravels (including Gravels Bank)	<20	<5
Great Ness	82	31
Great Wytheford	29	<10
Great/Little Sutton	22	10
Greete	33	14
Grimpo	50	21
Grindle	35	15
Grindley Brook Grinshill	110	52 70
Habberley	149 67	29
Hadnall	573	29 269
Halfway House	145	60
Halston/Plealey Road	56	23
Hampton Loade	157	68
Hanwood	1,100	506
Hanwood Bank	375	170
Harley	137	62
Harmer Hill	347	150
Hatton	<20	<10
Haughton (Upton Magna)	<20	<10
Haughton (West Felton)	24	10
Haytons Bent/Up Lo Hayton	108	51
Heath	<20	<10
Heath Common	<20	<10
Heath Hill	57	27
Heathton	57	24
Hemford	<20	<5
High Hatton	46	18
Highley/Netherton	3,195	1,462
Hill Houses	<20	<5
Hilton	176	75

Settlement	Settlement Population Estimate	Dwelling Estimate
Hindford	40	16
Hinstock	887	314
Hinton	32	13
Hints	141	60
Hodnet	669	274
Holdgate	22	10
Hollinwood	123	52
Homer	401	175
Hookagate	116	49
Hope	43	18
		10
Hope Bagot	28	
Hope Bowdler	137	56
Hopesay	64	29
Hopesgate	<20	<5
портоп Балк	73	31
Hopton Cangeford	<20	<10
Hopton Castle	51	23
Hopton Heath	36	16
Hopton Wafers	94	40
Hopton/Valeswood	103	39
Horderley	<20	<5
потатеу	32	11
Horsebridge	32	14
Howle	<20	<10
Hughley	41	18
Hungerford/Broadstone	62	29
Ightfield	201	82
Jackfield	107	51
Kemberton	192	83
Kempton	62	29
Kenley	49	21
Kinlet	63	26
Kinnerley	344	146
Kinton	116	44
Knockin	181	77
Knockin Heath	106	45
Knowbury	344	152
Lea	<20	<10
Lea Cross	76	31
Leaton	25	11
Lee	44	15
Lee Brockhurst	104	32
Leebotwood	110	48
Leigh	<20	40 <5
Leighton	128	58
Lilyhurst	27	13
Little Brampton	<20	<10
Little Brockton	<20	<5
Little Ness	108	41
Little Stretton	236	117
Little Worthen	<20	<5
Llanfair Waterdine	38	18
Llanyblodwel	71	30
Llanymynech	529	228
Llynclys	290	122
Lockleywood	73	29
Long Meadow End	49	22
Longden	332	135

Settlement	Settlement Population Estimate	Dwelling Estimate
Longden Common	107	45
Longford	59	24
Longnor	270	90
Longslow	27	11
Longville In The Dale	63	26
Longwood	38	17
Loppington	280	113
Lordstone	<20	<5
Loughton	<20	<10
Lower Frankton	61	24
Lower Hordley/Bagley Marsh	114	39
Ludlow	10,717	5,404
Lydbury North	231	108
Lydham	88	41
Lyneal	181	62
Lyth Bank/Lyth Hill	211	89
Maesbrook/Maesbrook Green	158	67
Maesbury	211	87
Maesbury Marsh	245	101
Mainstone	<20	<10
Mainstone	189	74
Market Drayton	12,075	5,449
Marshbrook	42	19
Marshook	118	51
	<20	<10
Meadowtown Melverley	33	14
Melverley Melverley Green	85	36
Merrington	38	17
Middle/Lower Hengoed	120	47
Middlehope	<20	<10
Middleton	98	41
Mistellatere Delana	48	19
Middleton Scriven	44	19
Middleton/Aston Square	51	21
Mill Green	34	13
Milson	44	18
Minsterley	1,558	670
Minton	30	15
Monkhopton	88	36
Montford	42	16
Montford Bridge	311	128
Morda	1,623	680
More	<20	<10
Moreton Corbet	36	11
Moreton Say	39	16
Morton/Morton Common	90	37
Morville	90	37
Much Wenlock	2,357	1,118
Muckley	<20	<10
Muckley Cross	<20	<10
Munslow	99	46
Myddle	361	143
Nantmawr	56	24
Nash	33	14
Neen Savage	<20	<14 <10
Neen Sollars	78	32
Neenton	88	32
Nesscliffe	218	83
INCOSCIIIE	210	03

Settlement	Settlement Population Estimate	Dwelling Estimate
Netchwood Common	40	16
New Marton	<20	<10
Newbanks	<20	<5
Newcastle	157	75
Newtown	97	39
Noneley/Commonwood/Ruewood	77	31
Norbury	62	29
Nordley	39	16
Nordley Common	79	33
Northwood	105	42
Norton	155	67
Norton In Hales	303	133
Nox	<20	<10
Obley	21	10
Oldbury	347	174
Ollerton	56	23
Onibury	109	54
Oreton	158	63
Oswestry	19,113	8,797
Overton	67	30
Pant Glas	51	20
Pant Glas	1,244	533
Pant Park Hall	585	243
Peaton	26	12
		12
Peatonstrand	<u>24</u> 96	
Pennerley/The Bog/Tankerville	<20	40
Pentervin		<5
Fende	55 <20	24 <5
Pentreheyling	27	11
Peplow Petton	87	34
Petton Picklescott	41	18
	235	103
Pipegate Pitchford	105	35
	27	12
Plaish Platt Lane	50	21
	124	51
Plealey Ploxgreen	124	47
Pont Faen	44	16
Pontesbury	1,897	850
Pontesbury Hill	222	96
Pontesford	81	35
Porthywaen	143	60
Posenhall	33	15
Prees	956	426
Prees Green	86	35
Prees Heath	126	52
Prees Higher Heath	1,170	483
Prees Lower Heath	71	29
Preston	22	10
Preston Brockhurst	75	23
Preston Gubbals	38	17
Preston Montford	38 <20	<10
	63	27
Priest Weston		
Priors Halton	<20	<10
Purslow	<20	<10
Quatford	343	158
Quatt	80	35

Settlement	Settlement Population Estimate	Dwelling Estimate
Queens Head	87	37
Quina Brook	76	32
RAF Tern Hill	607	107
Ratlinghope	<20	<10
Rednal	31	13
Rhoswiel	195	71
Rhyd-y-Croesau	<20	<10
Richards Castle/Batchcott	36	16
Romsley	73	32
Rorrington	37	16
Rosehill	101	27
Roughton	47	20
Round Oak	<20	<5
Rowley	<20	<5
KUWIUII	<20	<10
Ruckley/Langley	51	17
Rudae	35	15
Rudge Heath	<20	<10
Rushbury/Roman Bank	49	20
Rushton	40	18
Ruyton XI Towns	1,062	385
Ryton	100	43
Ryton (Condover)	139	59
Sansaw Heath	57	27
Seifton	<20	<5
Selattyn	131	51
Shawbury	2,322	877
Sheinton	29	13
Shelderton	<20	<10
Shelve	22	<10
Shepherds Lane/Calcott	173	71
Sheriffhales	363	155
Shifnal	6,991	3,215
Shipley	21	<10
Shipton	40	19
Shorthill	44	18
Shrawardine	124	47
Shrewsbury	75,200	33,597
Sibdon Carwood	<20 27	<10
Sidbury Siefton	55	<u>11</u> 26
Siefton Bache	28	13
Silvington	28 26	13
Snailbeach	328	140
Snitton	<20	<10
Soudley	39	16
Soudley (Great)	128	51
Spurtree/Hammerhill	58	25
St Martins Moor	37	23
St Martins/Ifton Heath	1,213	971
Stableford	61	26
Stanley Green	102	43
Stanmore Camp	156	68
Stanton Lacy	23	11
Stanton Long	42	20
Stanton Upon Hine Heath	217	85
Stanwardine in the Fields	56	22
Stapleton	118	50

Hierarchy of Settlements (2017)

Settlement	Settlement Population Estimate	Dwelling Estimate
Stapleton Common	66	28
Stiperstones/Perkins Beach	150	62
Stockton	<20	<10
Stoke Heath	343	92
Stoke St Milborough	74	31
Stoke Upon Tern	117	48
Stokesay	26	13
Stoney Stretton	49	20
Stottesdon	170	70
Stowe	21	10
	34	10
Street Dinas Strefford	44	20
	44 42	19
Stretford Bridge		
Stretton Westwood	31	15
Sutton Sutton Maddock	35	15
	67	29
Sweeney Mountain/Nant-Y-Caws	143	61
Tern Hill	72	22
Ternhill	72	22
Tetchill	307	105
The Down	23	10
The Hobbins	335	146
The Hope	30	14
The Sheet	206	84
The Smithies	<20	<10
The Wern	77	28
Ticklerton	51	21
Tilley	57	23
Tilstock	393	162
Tong	102	25
Tong Norton	110	27
Treflach	188	81
Trefonen	779	324
Tuckhill	28	12
Tugford	24	11
Twitchen (Three Ashes)	50	23
Tyrley	<20	<5
Uffington	142	64
Upper Affcot	<20	<10
Upper Astley	82	37
Upper Hengoed	41	16
Uppington	58	26
Upton Cressett	<20	<10
Upton Magna	206	93
Vennington	46	19
Vernolds Common	38	18
Vron Gate	38 <20	<10
Vron Gate		<10
Walcot	<20	
Walford Heath/Oldwood	135	59
Walkmill	<20	<10
Wall Under Heywood	110	45
Wallbank	41	17
Walton (Onibury)	<20	<10
Waterloo	26	11
Wattlesborough Heath	137	57
Weirbrook	32	12
Welsh Frankton/Perthy	190	65
Welshampton	214	102

Settlement	Settlement Population Estimate	Dwelling Estimate				
Welshend	28	12				
Wem Urban	6,151	2,879				
Wentnor	65	30				
Wern Ddu	<20	<10				
West Felton	730	300				
Westbury	659	285				
Westhope	266	124				
Westley	<20	<10				
Weston	39	16				
Weston (Stowe)	<20	<10				
Weston And Wixhill	153	60				
Weston Heath	43	17				
Weston Heath (Sherrifhales)	23	11				
Weston Lullingfields	108	42				
Weston Rhyn	1,944	779				
Weston Wharf/Weston Common	138	54				
Whitchurch Urban	10,104	4,548				
Whitcot	<20	<10				
Whitcot Keysett	50	24				
Whitemere	<20	<5				
Whittingslow	<20	<10				
Whittington	1,498	649				
Whitton	66	28				
Whittytree/Duxmoor	45	22				
Whixall	73	31				
Wilcott	168	64				
Wistanstow	147	66				
Wistanswick/Crickmery	238	96				
Withington	142	64				
Wollaston	24	10				
Wollerton	196	77				
Woodseaves	201	54				
Woofferton	58	26				
Woolstaston	27	12				
Woolston (Oswestry Parish)	58	24				
Woolston (Wistanstow Parish)	42	19				
Woore/Irelands Cross	775	342				
Wooton	21	<10				
Worfield	315	155				
Worthen	311	148				
Wotherton	46	20				
Wrentnall	35	15				
Wroxeter	60	27				
Wyken	68	29				
Wykey	37	14				
Yeaton	51	21				
Yockleton	219	90				
Yorton	35	15				

## **Appendix 3. Settlement Function Assessment**

- A3.1. Table 10 provides a summary of the results of the assessment of the services available within the screened-in settlements.
- A3.2. Specifically, it summarises the points awarded to the settlement based on the availability of:
  - A range of services and facilities;
  - Public transport links within the settlement (and whether these are regular during peak travel times);
  - Brodband provision; and
  - Significant employment opportunities.

Settlement	Place Plan	Public Transport Link	Regular Service Offered During Peak Travel Times	Nursery / Pre- School	Primary School	Secondary School	Hospital	NHS GP Surgery	NHS Dentist	Chemist / Pharmacist	Supermarket	Convenience Store	Post Office	Bank / Building Society
Shrewsbury	Shrewsbury	5	5	6	6	4	4	6	4	4	4	6	6	4
Bridgnorth	Bridgnorth	5	5	6	6	4	3	4	4	4	4	6	6	4
Oswestry	Oswestry	5	5	6	6	3	0	6	4	4	4	6	6	4
Market Drayton	Market Drayton	5	5	6	6	3	3	4	4	4	4	6	4	4
Whitchurch Urban	Whitchurch	5	5	6	6	3	3	4	4	4	4	6	4	4
Ludlow	Ludlow	5	5	6	6	3	3	6	4	4	4	6	6	4
Shifnal	Shifnal	5	5	6	6	3	0	4	3	3	4	6	4	3
Ellesmere Urban	Ellesmere	5	5	6	4	3	0	4	3	4	3	6	4	4
Wem Urban	Wem	5	5	6	4	3	0	4	4	4	3	6	4	3
Bishops Castle	Bishops Castle	5	5	4	4	3	3	4	3	3	3	6	4	3
Cleobury Mortimer	Cleobury Mortimer	5	5	4	4	3	0	4	3	3	3	6	4	3
Church Stretton	Church Stretton	5	5	4	4	3	0	4	4	3	3	4	4	3
Albrighton	Albrighton	5	5	6	6	0	0	4	3	3	3	4	4	3
Broseley	Broseley	5	5	6	6	0	0	4	3	3	0	6	4	3
Craven Arms	Craven Arms	5	5	4	4	0	0	4	4	3	3	4	4	3
Highley/Netherton	Highley	5	5	4	4	0	0	4	0	3	3	6	4	3
Much Wenlock	Much Wenlock	5	5	4	4	3	0	4	3	3	0	6	4	3
Bayston Hill	Shrewsbury	5	5	6	4	0	0	4	3	3	0	4	4	0
Pontesbury	Minsterely & Pontesbury	5	5	4	4	3	0	4	3	3	0	4	4	0
St Martins/Ifton Heath	Oswestry	5	5	4	4	3	0	0	0	3	3	4	4	0
Gobowen/Rhewl	Oswestry	5	5	4	4	0	0	0	3	3	0	4	4	0
Shawbury	Wem	5	5	6	4	0	0	4	0	3	0	4	4	0
Bucknell	Bishops Castle	5	5	4	4	0	0	0	0	0	0	4	4	0
Prees / Prees Wood	Whitchurch	5	5	4	4	0	0	4	0	3	0	6	4	0
Clun	Bishops Castle	5	0	0	4	0	0	4	0	0	3	0	4	0
Ruyton XI Towns	Oswestry	5	5	4	4	0	0	0	0	0	0	4	4	0
Kinnerley	Oswestry	5	5	4	4	0	0	0	0	0	0	4	4	0
Minsterley	Minsterely & Pontesbury	5	5	0	4	0	0	0	0	0	0	4	4	0
Dorrington	Shrewsbury	5	5	4	4	0	0	4	0	3	0	4	4	0
Hodnet/Hodnet Heath	Market Drayton	5	5	4	4	0	0	4	0	3	0	4	4	0
Llanymynech	Oswestry	5	5	4	4	0	0	0	0	0	0	4	4	0
Baschurch/Newtown/Prescot	Shrewsbury	5	5	4	0	3	0	4	0	0	0	4	4	0
Alveley	Bridgnorth	5	5	0	4	0	0	4	0	0	0	6	4	0
Clee Hill/The Knowle	Ludlow	5	5	4	4	0	0	0	0	3	0	4	4	0
Woore/Irelands Cross	Market Drayton	5	0	4	4	0	0	0	0	0	0	4	4	0
West Felton	Oswestry	5	5	4	4	0	0	0	0	0	0	4	4	0
Bomere Heath	Shrewsbury	5	5	0	4	0	0	0	0	3	3	0	4	0
Westbury	Shrewsbury	5	5	0	4	0	0	4	0	0	0	4	4	0
Pant/Pen-y-Coed	Oswestry	5	5	4	4	0	0	0	0	0	0	4	4	0
Clive	Wem	5	5	4	4	0	0	4	0	3	0	4	4	0
Ditton Priors	Bridgnorth	0	0	4	4	0	0	4	0	0	0	4	4	0
Morda	Oswestry	5	5	4	4	0	0	0	0	0	0	4	4	0
Nesscliffe	Shrewsbury	5	5	4 4	4	0	0	0	0	0	0	4	4	0
Hadnall	Wem	5	5	4 4	4	0	0	0	0	0	0	4	4	0
Whittington	Oswestry	5	5	4 4	4	0	0	0	0	0	0	4	4	0
Myddle	Wem	5	5	4	4	0	0	0	0	0	0	4	4	0
Worthen	Bishops Castle	5	5	4	4	0	0	4	0	0	0	6	0	0
Hinstock	Market Drayton	5	0	4	4	0	0	4	0	0	0	4	4	0
	Much Wenlock	5	5	4	4	0	0	4	0	0	0	4	4	0
Cressage Bicton		5	5	0	4	0	0	4	0	0	0	4	4	0
	Shrewsbury	5	5	4	4	0	0	0	0	0	0	4	4	0
Cockshutt	Ellesmere	•	-	4	1	-	0	0	0		0	4		0
Burford	Ludlow	5	5		4	0	v	, ř	Ţ	0	ů	ç	0	Ű
Chirbury	Bishops Castle	5	5	4	4	0	0	0	0	0	0	4	4	0
Trefonen	Oswestry	5	0	4	4	0	0	0	0	0	0	4	4	0
Ford	Shrewsbury	5	5	0	4	0	0	0	0	0	0	4	0	0
Hanwood	Shrewsbury	5	5	0	4	0	0	0	0	0	0	4	4	0
Weston Rhyn/Preesgweene	Oswestry	5	5	4	4	0	0	0	0	0	0	6	0	0

Settlement	Place Plan	Public House	Petrol Station	Place of Worship	Community Hall	Library	Leisure Centre	Children's Playground	Outdoor Sports Facility	Amenity Green Space	Super Fast Broadband	Employment	Total	Status
Shrewsbury	Shrewsbury	4	6	4	6	4	4	4	4	4	5	7	116	Strategic Centre
Bridgnorth	Bridgnorth	4	4	4	6	3	4	4	4	4	5	7	110	Principal Centre
Oswestry	Oswestry	4	6	4	6	3	4	4	4	4	5	7	110	Principal Centre
Market Drayton	Market Drayton	4	6	4	6	3	4	4	4	4	5	7	109	Principal Centre
Whitchurch Urban	Whitchurch	4	6	4	6	3	4	4	4	3	5	7	108	Principal Centre
Ludlow	Ludlow	4	4	4	0	3	3	4	4	4	5	7	104	Principal Centre
Shifnal	Shifnal	4	4	4	6	3	3	4	4	4	5	7	100	Key Centre
Ellesmere Urban	Ellesmere	4	4	4	6	3	3	4	4	4	5	7	99	Key Centre
Wem Urban	Wem	4	6	4	4	3	3	4	4	4	5	7	99	Key Centre
Bishops Castle	Bishops Castle	4	4	4	6	3	3	4	4	3	5	7	97	Key Centre
Cleobury Mortimer	Cleobury Mortimer	4	4	4	6	3	4	4	3	4	5	7	95	Key Centre
Church Stretton	Church Stretton	4	4	4	6	3	3	3	4	3	5	7	92	Key Centre
Albrighton	Albrighton	4	4	4	6	3	0	3	4	3	5	7	89	Key Centre
Broseley	Broseley	4	4	4	6	3	0	4	4	4	5	5	88	Key Centre
Craven Arms	Craven Arms	4	6	4	6	3	0	4	3	3	5	7	88	Key Centre
Highley/Netherton	Highley	4	4	3	6	3	3	3	4	3	5	7	86	Key Centre
Much Wenlock	Much Wenlock	4		1	0 4	3	0	3		1	5	7	86	Key Centre
		4	4	4	6	3	0	4	4	4	5	7	83	Community Hub
Bayston Hill Pontesbury	Shrewsbury Minsterely & Pontesbury	4	4	4	0 4	3	3	3	4	4	5	7	83 80	Community Hub
		4	4	4	4	0	3	4	4	0	5	7	73	
St Martins/Ifton Heath	Oswestry			4	4 6	3	-		3	0	-	7		Community Hub
Gobowen/Rhewl	Oswestry	4	0		0 4	•	0	3	4	4	5	5	70	Community Hub
Shawbury	Wem	4	4	3		3	0	3	4	0	5	5	70	Community Hub
Bucknell	Bishops Castle	4	4	3	6	3	0	4	3	3	5	7	68	Community Hub
Prees / Prees Wood	Whitchurch	0	0	4	4	3	0	3	3	0	5	7	64	Community Hub
Clun	Bishops Castle	4	4	3	6	3	0	3	4	4	5	/	63	Community Hub
Ruyton XI Towns	Oswestry	4	0	3	4	3	0	4	3	3	5	/	62	Community Hub
Kinnerley	Oswestry	3	0	3	4	3	0	3	4	3	5	/	61	Community Hub
Minsterley	Minsterely & Pontesbury	3	4	4	4	3	0	4	4	0	5	/	60	Community Hub
Dorrington	Shrewsbury	3	0	3	0	3	0	3	3	0	5	7	60	Community Hub
Hodnet/Hodnet Heath	Market Drayton	3	0	3	4	3	0	4	4	0	5	0	59	Community Hub
Llanymynech	Oswestry	4	4	4	6	3	0	3	4	0	5	0	59	Community Hub
Baschurch/Newtown/Prescot	Shrewsbury	4	0	3	4	3	0	4	4	3	5	0	59	Community Hub
Alveley	Bridgnorth	4	0	3	6	3	0	3	4	0	5	0	56	Community Hub
Clee Hill/The Knowle	Ludlow	4	0	3	4	3	0	0	3	0	5	5	56	Community Hub
Woore/Irelands Cross	Market Drayton	4	0	3	4	3	0	3	4	3	5	5	55	Community Hub
West Felton	Oswestry	3	0	4	4	3	0	3	4	3	5	0	55	Community Hub
Bomere Heath	Shrewsbury	3	0	4	6	3	0	3	4	3	5	0	55	Community Hub
Westbury	Shrewsbury	3	4	3	4	3	0	4	3	0	5	0	55	Community Hub
Pant/Pen-y-Coed	Oswestry	3	0	3	4	3	0	3	0	0	5	7	54	Community Hub
Clive	Wem	3	0	3	4	3	0	0	0	3	5	0	54	Community Hub
Ditton Priors	Bridgnorth	3	4	3	4	3	0	0	4	0	5	7	53	Community Hub
Morda	Oswestry	4	0	3	4	0	0	4	3	4	5	0	53	Community Hub
Nesscliffe	Shrewsbury	4	6	0	4	3	0	3	3	3	0	5	53	Community Hub
Hadnall	Wem	3	0	3	4	3	0	3	3	3	5	0	53	Community Hub
Whittington	Oswestry	4	0	3	4	0	0	3	3	4	5	0	52	Community Hub
Myddle	Wem	3	0	3	4	3	0	4	0	3	5	5	52	Community Hub
Worthen	Bishops Castle	0	0	4	4	3	0	3	4	0	5	0	51	Community Hub
Hinstock	Market Drayton	3	0	3	4	3	0	3	4	0	5	5	51	Community Hub
Cressage	Much Wenlock	0	0	3	4	3	0	3	3	0	5	0	51	Community Hub
Bicton	Shrewsbury	3	4	4	4	3	0	3	4	0	5	7	51	Community Hub
Cockshutt	Ellesmere	3	0	3	4	3	0	3	3	0	5	0	50	Community Hub
Burford	Ludlow	3	4	3	4	3	0	0	3	0	5	7	50	Community Hub
Chirbury	Bishops Castle	3	0	3	6	3	0	3	0	0	5	0	49	Community Hub
Trefonen	Oswestry	3	0	3	4	3	0	3	4	3	5	0	49	Community Hub
Ford	Shrewsbury	3	4	3	4	3	0	3	3	3	5	0	49	Community Hub
Hanwood	Shrewsbury	3	- <del>-</del>	3	6	3	0	3	4	0	5	0	49	Community Hub
			· · ·	1 5		5		, J			1 5	U U		

Settlement	Place Plan	Public Transport Link	Regular Service Offered During Peak Travel Times	Nursery / Pre- School	Primary School	Secondary School	Hospital	NHS GP Surgery	NHS Dentist	Chemist / Pharmacist	Supermarket	Convenience Store	Post Office	Bank / Building Society
Wistanstow	Craven Arms	5	5	4	4	0	0	0	0	0	0	4	0	0
Knockin	Oswestry	5	5	0	0	0	0	4	0	0	0	4	4	0
Cross Houses	Shrewsbury	5	5	0	0	0	0	0	0	0	0	0	0	0
Condover	Shrewsbury	5	5	0	4	0	0	0	0	0	0	4	4	0
Longden	Shrewsbury	5	5	0	4	0	0	0	0	0	0	4	0	0
Worfield	Bridgnorth	5	5	0	4	0	0	0	0	0	0	4	0	0
Hopton Wafers	Cleobury Mortimer	5	5	0	0	0	0	0	0	0	0	4	0	0
Dudleston Heath/Gadlas	Ellesmere	5	5	0	4	0	0	0	0	0	0	0	4	0
Beckbury	Albrighton	5	5	4	4	0	0	0	0	0	0	0	0	0
Cosford/Donington	Albrighton	5	5	4	0	0	0	0	0	0	0	0	0	0
Norton	Bridgnorth	5	5	0	0	0	0	0	0	0	0	4	0	0
Tilstock	Whitchurch	5	5	4	4	0	0	0	0	0	0	0	0	0
Brockton (Worthen with Shelve)	Bishops Castle	5	5	0	4	0	0	4	0	0	0	0	0	0
Claverley	Bridgnorth	0	0	0	4	0	0	0	0	0	0	4	4	0
Cheswardine	Market Drayton	0	0	4	4	0	0	0	0	0	0	4	0	0
Chirk Bank/Gledrid	Oswestry	5	5	0	0	0	0	0	0	0	0	4	0	0
Wall Under Heywood	Church Stretton	5	5	4	4	0	0	0	0	0	0	0	0	0
Welshampton	Ellesmere	5	5	4	4	0	0	0	0	0	0	0	0	0
Adderley	Market Drayton	0	0	4	4	0	0	0	0	0	0	0	4	0
Lydbury North	Bishops Castle	5	0	0	4	0	0	0	0	0	0	4	4	0
Longnor	Church Stretton	5	5	0	4	0	0	0	0	0	0	0	0	0
Sheriffhales	Shifnal	5	0	4	4	0	0	0	0	0	0	0	0	0
Annscroft	Shrewsbury	5	5	0	0	0	0	0	0	0	0	0	0	0
Harmer Hill	Wem	5	5	0	0	0	0	0	0	0	0	0	0	0
Diddlebury	Craven Arms	5	0	4	4	0	0	0	0	0	0	0	0	0
Chelmarsh	Highley	5	5	0	0	0	0	0	0	0	0	0	0	0
Norton In Hales	Market Drayton	0	0	6	0	0	0	0	0	0	0	0	0	0
Buildwas	Much Wenlock	5	5	4	0	0	0	0	0	0	0	0	0	0
Wattlesborough Heath	Shrewsbury	0	0	4	0	0	0	0	0	0	0	4	4	0
Clungunford	Bishops Castle	5	5	0	0	0	0	0	0	0	0	0	0	0
Morville	Bridgnorth	5	5	0	4	0	0	0	0	0	0	0	0	0
Stottesdon	Cleobury Mortimer	5	0	4	4	0	0	0	0	0	0	4	0	0
Prees Higher Heath	Whitchurch	5	5	4	4	0	0	0	0	0	0	4	0	0
All Stretton	Church Stretton	5	5	0	0	0	0	0	0	0	0	0	0	0
RAF Tern Hill	Market Drayton	5	5	4	0	0	0	0	0	0	0	4	0	0
Alberbury	Shrewsbury	5	5	4	0	0	0	0	0	0	0	4	0	0
Atcham	Shrewsbury	5	5	0	0	0	0	0	0	0	0	0	0	0
	Wem	0	0	4	4	0	0	0	0	0	0	0	0	0
Newtown		5	0	'	4	-	0	0		0	0	0	0	0
Clunton Marton	Bishops Castle	5	5	0	0	0	0	0	0	0	0	0		0
	Bishops Castle	5	5	0	0	0	0	4	0	0	0	0	0	0
Doddington Acton Burnell	Bridgnorth Church Stretton					-	Ť		-		-			0
Acton Burnell Aston-On-Clun		5	0	0	0	0	0	0	0	0	0	4	4	-
	Craven Arms	5	0	0	0	0	0	0	0	0	0	4	0	0
Stiperstones/Perkins Beach	Bishops Castle	5	5	0	4	0	0	0	0	0	0	4	0	0
Ashford Carbonell	Ludlow Market Drouten	0	0	4	4	0	0	0	0	0	0	0	0	0
Childs Ercall	Market Drayton	0	0	0	0	0	0	0	0	0	0	0	0	0
Park Hall	Oswestry	5	5	0	0	0	0	0	0	0	0	0	0	0
Ryton (Great & Little) (Condover)	Shrewsbury	5	5	0	0	0	0	0	0	0	0	0	0	0
Walford Heath/Oldwood	Shrewsbury	5	5	0	0	0	0	0	0	0	0	0	0	0
Loppington	Wem	0	0	0	0	0	0	0	0	0	0	4	4	0
Cardington	Church Stretton	5	0	0	0	0	0	0	0	0	0	0	0	0
Bitterley	Ludlow	5	0	4	4	0	0	0	0	0	0	0	0	0
Yockleton	Shrewsbury	5	5	0	0	0	0	0	0	0	0	0	0	0
Calverhall	Whitchurch	0	0	0	0	0	0	0	0	0	0	0	0	0
Knockin Heath	Oswestry	5	5	0	0	0	0	0	0	0	0	0	0	0
Porthywaen	Oswestry	5	5	0	0	0	0	0	0	0	0	0	0	0
Upton Magna	Shrewsbury	5	0	0	4	0	0	0	0	0	0	0	0	0

Settlement	Place Plan	Public House	Petrol Station	Place of Worship	Community Hall	Library	Leisure Centre	Children's Playground	Outdoor Sports Facility	Amenity Green Space	Super Fast Broadband	Employment	Total	Status
Wistanstow	Craven Arms	3	0	3	6	0	0	3	3	0	5	0	45	Other Rural Settlements
Knockin	Oswestry	3	0	3	4	0	0	0	3	0	5	5	45	Other Rural Settlements
Cross Houses	Shrewsbury	3	4	3	4	3	0	3	0	3	5	5	43	Other Rural Settlements
Condover	Shrewsbury	0	0	3	6	3	0	0	3	0	5	0	42	Other Rural Settlements
Longden	Shrewsbury	3	0	3	4	3	0	3	3	0	5	0	42	Other Rural Settlements
Worfield	Bridgnorth	4	0	3	4	3	0	0	4	0	5	0	41	Other Rural Settlements
Hopton Wafers	Cleobury Mortimer	3	4	0	4	0	0	3	0	3	5	5	41	Other Rural Settlements
Dudleston Heath/Gadlas	Ellesmere	3	0	3	4	0	0	0	3	0	5	5	41	Other Rural Settlements
Beckbury	Albrighton	3	0	3	0	3	0	0	3	0	5	5	40	Other Rural Settlements
Cosford/Donington	Albrighton	0	4	3	4	3	0	0	0	0	5	7	40	Other Rural Settlements
Norton	Bridgnorth	3	0	3	4	3	0	0	3	0	5	5	40	Other Rural Settlements
Tilstock	Whitchurch	3	0	3	4	3	0	0	4	0	5	0	40	Other Rural Settlements
Brockton (Worthen with Shelve)	Bishops Castle	3	0	3	4	3	0	3	0	0	5	0	39	Other Rural Settlements
Claverley	Bridgnorth	4	0	3	4	3	0	0	3	0	5	5	39	Other Rural Settlements
Cheswardine	Market Drayton	4	0	3	4	3	0	4	3	0	5	0	38	Other Rural Settlements
Chirk Bank/Gledrid	Oswestry	4	4	3	4	0	0	3	0	0	5	0	37	Other Rural Settlements
Wall Under Heywood	Church Stretton	0	0	0	4	3	0	3	3	0	5	0	36	Other Rural Settlements
Welshampton	Ellesmere	3	0	3	4	3	0	0	0	0	5	0	36	Other Rural Settlements
Adderley	Market Drayton	3	0	3	4	3	0	3	3	0	5	0	36	Other Rural Settlements
	Bishops Castle	3	0	3	4	3	0	0	0	0	5	0	35	Other Rural Settlements
Lydbury North		0	-	3	4	3	0	0	0	0	5	5	35	Other Rural Settlements
Longnor	Church Stretton Shifnal	3	0	÷	4	-	0	Ţ	0	3	5	, , ,		Other Rural Settlements
Sheriffhales		-	0	3		3	0	0	0	3 0	5	0	34	
Annscroft	Shrewsbury	0	0	3	0	3	v	3	- v	ş	Ţ.	1	34	Other Rural Settlements
Harmer Hill	Wem	4	0	3	4	0	0	0	0	3	5	5	34	Other Rural Settlements
Diddlebury	Craven Arms	3	0	3	6	3	0	0	0	0	5	0	33	Other Rural Settlements
Chelmarsh	Highley	4	0	3	4	3	0	0	4	0	5	0	33	Other Rural Settlements
Norton In Hales	Market Drayton	3	0	3	4	3	0	3	3	3	5	0	33	Other Rural Settlements
Buildwas	Much Wenlock	0	0	0	4	0	0	3	3	0	5	0	33	Other Rural Settlements
Wattlesborough Heath	Shrewsbury	0	0	3	4	3	0	3	3	0	5	0	33	Other Rural Settlements
Clungunford	Bishops Castle	0	0	3	4	3	0	3	4	0	5	0	32	Other Rural Settlements
Morville	Bridgnorth	3	0	3	4	3	0	0	0	0	5	0	32	Other Rural Settlements
Stottesdon	Cleobury Mortimer	3	0	0	4	3	0	0	0	0	5	0	32	Other Rural Settlements
Prees Higher Heath	Whitchurch	0	0	0	6	3	0	0	3	0	5	5	32	Other Rural Settlements
All Stretton	Church Stretton	3	0	3	4	3	0	3	0	0	5	0	31	Other Rural Settlements
RAF Tern Hill	Market Drayton	0	4	0	4	0	0	0	0	0	5	0	31	Other Rural Settlements
Alberbury	Shrewsbury	3	0	3	4	3	0	0	3	0	5	0	31	Other Rural Settlements
Atcham	Shrewsbury	3	0	3	4	3	0	0	3	0	5	0	31	Other Rural Settlements
Newtown	Wem	0	0	0	4	3	0	0	3	3	5	5	31	Other Rural Settlements
Clunton	Bishops Castle	3	0	3	4	3	0	0	0	0	5	7	30	Other Rural Settlements
Marton	Bishops Castle	4	0	4	4	3	0	0	0	0	5	0	30	Other Rural Settlements
Doddington	Bridgnorth	0	0	3	0	3	0	0	0	0	5	5	30	Other Rural Settlements
Acton Burnell	Church Stretton	0	0	3	0	3	0	0	3	3	5	0	30	Other Rural Settlements
Aston-On-Clun	Craven Arms	3	0	3	4	3	0	0	0	3	5	0	30	Other Rural Settlements
Stiperstones/Perkins Beach	Bishops Castle	3	0	0	0	3	0	0	0	0	5	0	29	Other Rural Settlements
Ashford Carbonell	Ludlow	0	0	3	4	3	0	3	3	0	5	0	29	Other Rural Settlements
Childs Ercall	Market Drayton	0	0	3	4	3	0	3	4	0	5	7	29	Other Rural Settlements
Park Hall	Oswestry	0	0	0	0	0	0	0	4	3	5	7	29	Other Rural Settlements
Ryton (Great & Little) (Condover)	Shrewsbury	3	0	4	4	3	0	0	0	0	5	0	29	Other Rural Settlements
Walford Heath/Oldwood	Shrewsbury	0	0	0	0	3	3	0	3	0	5	5	29	Other Rural Settlements
Loppington	Wem	0	0	3	4	3	0	3	3	0	5	0	29	Other Rural Settlements
Cardington	Church Stretton	3	0	3	4	3	0	0	0	0	5	5	28	Other Rural Settlements
Bitterley	Ludlow	0	0	3	4	0	0	3	0	0	5	0	28	Other Rural Settlements
Yockleton	Shrewsbury	3	0	3	4	3	0	0	0	0	5	0	28	Other Rural Settlements
Calverhall	Whitchurch	3	0	3	4	3	0	3	1	3	5	0	28	Other Rural Settlements
Knockin Heath		0	0	4	4	3	0	0	4	0	5	5	20	Other Rural Settlements
	Oswestry	-	-		0 4	-	0		0		-	-		
Porthywaen	Oswestry	3	0	0	4	0	0	0	, v	0	5	5	27	Other Rural Settlements
Upton Magna	Shrewsbury	3	U	്	4	3	U	0	0	0	5	0	27	Other Rural Settlements

Settlement	Place Plan	Public Transport Link	Regular Service Offered During Peak Travel Times	Nursery / Pre- School	Primary School	Secondary School	Hospital	NHS GP Surgery	NHS Dentist	Chemist / Pharmacist	Supermarket	Convenience Store	Post Office	Bank / Building Society
Ash Magna/Ash Parva	Whitchurch	0	0	0	0	0	0	0	0	0	0	0	0	0
Grindley Brook	Whitchurch	5	5	0	0	0	0	0	0	0	0	0	0	0
Burwarton	Bridgnorth	5	0	4	0	0	0	0	0	0	0	0	0	0
Eardington	Bridgnorth	5	5	0	0	0	0	0	0	0	0	0	0	0
Hilton	Bridgnorth	5	5	0	0	0	0	0	0	0	0	0	0	0
Eaton Constantine	Shrewsbury	5	5	0	0	0	0	0	0	0	0	0	0	0
Uffington	Shrewsbury	5	0	0	0	0	0	0	0	0	0	0	0	0
Weston Lullingfields	Shrewsbury	5	5	0	4	0	0	0	0	0	0	0	0	0
Weston Wharf/Weston Common	Shrewsbury	5	5	0	4	0	0	0	0	0	0	0	0	0
Prees Heath	Whitchurch	5	5	0	0	0	0	0	0	0	0	4	0	0
Snailbeach	Bishops Castle	5	5	0	0	0	0	0	0	0	0	0	0	0
Culmington	Craven Arms	5	5	0	0	0	0	0	0	0	0	0	0	0
Welsh Frankton/Perthy	Ellesmere	5	5	0	0	0	0	0	0	0	0	0	0	0
Maesbury Marsh	Oswestry	5	5	0	0	0	0	0	0	0	0	0	0	0
Quatford	Bridgnorth	5	5	0	0	0	0	0	0	0	0	0	0	0
Caynham	Ludlow	5	0	4	0	0	0	0	0	0	0	0	0	0
(Cound)/Upper Cound	Shrewsbury	0	0	0	0	0	0	0	0	0	0	0	0	0
Castle Pulverbatch	Shrewsbury	5	5	0	0	0	0	0	0	0	0	0	0	0
Halfway House	Shrewsbury	5	5	0	0	0	0	0	0	0	0	0	0	0
Leighton	Shrewsbury	5	5	0	0	0	0	0	0	0	0	0	0	0
Grinshill	Wem	0	0	0	0	0	0	0	0	0	0	0	0	0
Newcastle	Bishops Castle	0	0	0	4	0	0	0	0	0	0	0	0	0
Withington	Shrewsbury	5	0	0	0	0	0	0	0	0	0	0	0	0
Tong	Albrighton	0	0	0	0	0	0	0	0	0	0	0	0	0
Ackleton	Bridgnorth	5	5	0	0	0	0	0	0	0	0	0	0	0
Leebotwood	Church Stretton	5	5	0	0	0	0	0	0	0	0	0	0	0
Little Stretton	Church Stretton	5	5	0	0	0	0	0	0	0	0	0	0	0
Onibury	Ludlow	5	5	0	4	0	0	0	0	0	0	0	0	0
Wollerton	Market Drayton	5	5	0	0	0	0	0	0	0	0	0	0	0
Wilcott	Shrewsbury	0	0	0	0	0	0	0	0	0	0	0	0	0
Stoke Upon Tern	Market Drayton	0	0	4	4	0	0	0	0	0	0	0	0	0
Llynclys	Oswestry	5	5	0	0	0	0	0	0	0	0	0	0	0
Kemberton	Shifnal	5	5	0	0	0	0	0	0	0	0	0	0	0
Ryton	Shifnal	5	5	0	0	0	0	0	0	0	0	0	0	0
Longden Common	Shrewsbury	5	5	0	0	0	0	0	0	0	0	0	0	0
Montford Bridge	Shrewsbury	5	5	0	0	0	0	0	0	0	0	0	0	0
Ightfield	Whitchurch	0	0	0	0	0	0	0	0	0	0	0	0	0
Elson	Ellesmere	5	5	0	0	0	0	0	0	0	0	0	0	0
Knowbury	Ludlow	5	0	0	0	0	0	0	0	0	0	0	0	0
Faulsgreen (Fauls)	Whitchurch	0	0	0	0	0	0	0	0	0	0	0	0	0
Tong Norton	Albrighton	0	0	0	0	0	0	0	0	0	0	0	0	0
Clunbury	Bishops Castle	0	0	0	4	0	0	0	0	0	0	0	0	0
Jackfield	Broseley	5	5	0	0	0	0	0	0	0	0	0	0	0
Harley	Much Wenlock	5	5	0	0	0	0	0	0	0	0	0	0	0
Maesbrook/Maesbrook Green	Oswestry	0	0	0	0	0	0	0	0	0	0	0	0	0
Hanwood Bank	Shrewsbury	5	5	0	0	0	0	0	0	0	0	0	0	0
Stanmore Camp	Bridgnorth	0	0	0	0	0	0	0	0	0	0	0	0	0
Munslow	Craven Arms	5	5	0	0	0	0	0	0	0	0	0	0	0
Wistanswick/Crickmery	Market Drayton	0	0	0	0	0	0	0	0	0	0	0	0	0
Selattyn	Oswestry	0	0	0	4	0	0	0	0	0	0	0	0	0
Astley	Shrewsbury	0	0	0	0	0	0	0	0	0	0	0	0	0
Hookagate	Shrewsbury	5	5	0	0	0	0	0	0	0	0	0	0	0
Burlton	Wem	5	5	0	0	0	0	0	0	0	0	0	0	0
Stanton Upon Hine Heath	Wem	0	0	0	0	0	0	0	0	0	0	0	0	0
Hope Bowdler	Church Stretton	5	0	0	0	0	0	0	0	0	0	0	0	0
Pitchford	Church Stretton	5	0	0	0	0	0	0	0	0	0	0	0	0
Aston Munslow	Craven Arms	5	0	0	0	0	0	0	0	0	0	0	0	0

Settlement	Place Plan	Public House	Petrol Station	Place of Worship	Community Hall	Library	Leisure Centre	Children's Playground	Outdoor Sports Facility	Amenity Green Space	Super Fast Broadband	Employment	Total	Status
Ash Magna/Ash Parva	Whitchurch	3	0	0	4	3	0	3	4	0	5	5	27	Other Rural Settlements
Grindley Brook	Whitchurch	3	4	0	0	0	0	0	0	0	5	5	27	Other Rural Settlements
Burwarton	Bridgnorth	3	0	3	0	3	0	0	0	3	5	0	26	Other Rural Settlements
Eardington	Bridgnorth	4	0	0	4	0	0	0	0	3	5	0	26	Other Rural Settlements
Hilton	Bridgnorth	0	0	0	0	3	0	3	0	0	5	5	26	Other Rural Settlements
Eaton Constantine	Shrewsbury	3	0	4	4	0	0	0	0	0	5	0	26	Other Rural Settlements
Uffington	Shrewsbury	3	0	3	4	3	0	0	3	0	5	0	26	Other Rural Settlements
Weston Lullingfields	Shrewsbury	0	0	3	4	0	0	0	0	0	5	0	26	Other Rural Settlements
Weston Wharf/Weston Common	Shrewsbury	0	0	3	4	0	0	0	0	0	5	0	26	Other Rural Settlements
Prees Heath	Whitchurch	3	4	0	0	0	0	0	0	0	5	0	26	Other Rural Settlements
Snailbeach	Bishops Castle	0	0	0	4	3	0	3	0	0	5	0	25	Other Rural Settlements
Culmington	Craven Arms	0	0	3	4	3	0	0	0	0	5	0	25	Other Rural Settlements
Welsh Frankton/Perthy	Ellesmere	0	0	3	4	3	0	0	0	0	5	0	25	Other Rural Settlements
Maesbury Marsh	Oswestry	4	0	3	0	3	0	0	0	0	5	0	25	Other Rural Settlements
Quatford	Bridgnorth	3	0	3	0	3	0	0	0	0	5	0	24	Other Rural Settlements
Caynham	Ludlow	0	0	3	4	3	0	0	0	0	5	0	24	Other Rural Settlements
(Cound)/Upper Cound	Shrewsbury	3	0	3	6	3	0	0	4	0	5	0	24	Other Rural Settlements
Castle Pulverbatch	Shrewsbury	3	0	3	0	0	0	0	0	3	5	0	24	Other Rural Settlements
Halfway House	Shrewsbury	3	0	3	0	3	0	0	0	0	5	0	24	Other Rural Settlements
Leighton	Shrewsbury	3	0	3	0	3	0	0	0	0	5	0	24	Other Rural Settlements
Grinshill	Wem	3	0	3	4	3	0	0	3	3	5	0	24	Other Rural Settlements
Newcastle	Bishops Castle	0	0	3	4	3	0	0	4	0	5	0	23	Other Rural Settlements
Withington	Shrewsbury	3	0	3	4	3	0	0	0	0	5	0	23	Other Rural Settlements
Tong	Albrighton	3	4	3	4	3	0	0	0	0	5	0	22	Other Rural Settlements
Ackleton	Bridgnorth	4	0	0	0	0	0	0	3	0	5	0	22	Other Rural Settlements
Leebotwood	Church Stretton	3	0	0	4	0	0	0	0	0	5	0	22	Other Rural Settlements
Little Stretton	Church Stretton	0	0	3	4	0	0	0	0	0	5	0	22	Other Rural Settlements
Onibury	Ludlow	0	0	0	0	3	0	0	0	0	5	0	22	Other Rural Settlements
Wollerton	Market Drayton	0	0	0	0	3	0	0	4	0	5	0	22	Other Rural Settlements
Wilcott	Shrewsbury	0	0	3	0	0	0	3	3	3	5	5	22	Other Rural Settlements
Stoke Upon Tern	Market Drayton	0	0	0	0	0	0	3	0	0	5	5	21	Other Rural Settlements
Llynclys	Oswestry	3	0	0	0	0	0	3	0	0	5	0	21	Other Rural Settlements
Kemberton	Shifnal	3	0	0	0	3	0	0	0	0	5	0	21	Other Rural Settlements
Ryton	Shifnal	0	0	3	0	3	0	0	0	0	5	0	21	Other Rural Settlements
Longden Common	Shrewsbury	3	0	0	0	3	0	0	0	0	5	0	21	Other Rural Settlements
Montford Bridge	Shrewsbury	3	0	0	0	3	0	0	0	0	5	0	21	Other Rural Settlements
Ightfield	Whitchurch	0	0	3	4	3	0	3	3	0	5	0	21	Other Rural Settlements
Elson	Ellesmere	0	0	0	0	0	0	0	0	0	5	5	20	Other Rural Settlements
Knowbury	Ludlow	0	0	3	4	3	0	0	0	0	5	0	20	Other Rural Settlements
Faulsgreen (Fauls)	Whitchurch	0	0	3	4	3	0	0	0	0	5	5	20	Other Rural Settlements
Tong Norton	Albrighton	3	4	3	4	0	0	0	0	0	5	0	19	Other Rural Settlements
Clunbury	Bishops Castle	0	0	3	4	3	0	0	0	0	5	0	19	Other Rural Settlements
Jackfield	Broseley	4	0	0	0	0	0	0	0	0	5	0	19	Other Rural Settlements
Harley	Much Wenlock	0	0	0	4	0	0	0	0	0	5	0	19	Other Rural Settlements
Maesbrook/Maesbrook Green	Oswestry	3	0	4	4	3	0	0	0	0	5	0	19	Other Rural Settlements
Hanwood Bank	Shrewsbury	0	0	4	0	0	0	4	0	0	5	0	19	Other Rural Settlements
Stanmore Camp	Bridgnorth	0	0	0	0	3	0	0	0	3	5	7	19	Other Rural Settlements
Munslow	Craven Arms	0	0	3	0	0	0	0	0	0	5	0	18	Other Rural Settlements
Wistanswick/Crickmery	Market Drayton	3	0	3	4	3	0	0	0	0	5	0	18	Other Rural Settlements
Selattyn	Oswestry	3	0	3	4	3	0	0	0	0	5	0	18	Other Rural Settlements
Astley	Shrewsbury	3	0	3	4	3	0	0	0	0	5	0	18	Other Rural Settlements
<u> </u>	Shrewsbury	0	0	0	4	3	0	0	0	0	5	0	18	Other Rural Settlements
Hookagate	Wem	3	0	0	-	3 0		0	0	0	5	-		
Burlton Stanton Upon Hing Heath	Wem	3	0	0	0 4	0	0	0	0	0	5	0	18	Other Rural Settlements
Stanton Upon Hine Heath		-	<u> </u>	3	4	, v	-		÷	÷	-	0	18	Other Rural Settlements
Hope Bowdler	Church Stretton	0	0	Ţ		0	0	0	0	0	5	0	17	Other Rural Settlements
Pitchford	Church Stretton	0	0	3	4	0	0	0	0	0	5	0	17	Other Rural Settlements
Aston Munslow	Craven Arms	U	4	0	0	3	0	0	0	0	5	0	17	Other Rural Settlements

Settlement	Place Plan	Public Transport Link	Regular Service Offered During Peak Travel Times	Nursery / Pre- School	Primary School	Secondary School	Hospital	NHS GP Surgery	NHS Dentist	Chemist / Pharmacist	Supermarket	Convenience Store	Post Office	Bank / Building Society
(The) Sheet	Ludlow	5	0	0	0	0	0	0	0	0	0	0	0	0
Badger	Albrighton	5	5	0	0	0	0	0	0	0	0	0	0	0
Oreton	Cleobury Mortimer	0	0	0	4	0	0	0	0	0	0	0	0	0
Grafton	Shrewsbury	0	0	0	0	0	0	0	0	0	0	0	0	0
Pennerley/The Bog/Tankerville	Bishops Castle	5	0	0	0	0	0	0	0	0	0	0	0	0
Ploxgreen	Minsterely & Pontesbury	5	5	0	0	0	0	0	0	0	0	0	0	0
Babbinswood	Oswestry	5	0	0	0	0	0	0	0	0	0	0	0	0
Maesbury	Oswestry	5	5	0	0	0	0	0	0	0	0	0	0	0
Sweeney Mountain/Nant-Y-Caws	Oswestry	5	5	0	0	0	0	0	0	0	0	0	0	0
Little Ness	Shrewsbury	0	0	0	0	0	0	0	0	0	0	0	0	0
Shrawardine	Shrewsbury	0	0	0	0	0	0	0	0	0	0	0	0	0
Stapleton	Shrewsbury	0	0	0	0	0	0	0	0	0	0	0	0	0
Edgebolton/Moretonmill	Wem	5	5	0	0	0	0	0	0	0	0	0	0	0
Weston And Wixhill	Wem	0	0	0	0	0	0	0	0	0	0	0	0	0
Billingsley	Bridgnorth	0	0	0	0	0	0	0	0	0	0	0	0	0
Frodesley	Church Stretton	5	0	0	0	0	0	0	0	0	0	0	0	0
Rhoswiel	Oswestry	0	0	0	0	0	0	0	0	0	0	0	0	0
Treflach				0	0	0	0	0	0	0	0	0	0	0
	Oswestry	5	0	0	0	0	0	0	0	0	0	0	0	0
Hampton Loade	Bridgnorth	0			Ţ	, ř	, v	÷	0	0				
Westhope	Craven Arms	0	0	0	0	0	0	0	0	, v	0	0	0	0
Marchamley	Market Drayton	0	0	0	0	0	0	0	0	0	0	0	0	0
Rosehill	Market Drayton	0	0	4	0	0	0	0	0	0	3	0	0	0
Pipegate	Market Drayton	0	0	0	0	0	0	0	0	0	0	0	0	0
Kinton	Shrewsbury	0	0	0	0	0	0	0	0	0	0	0	0	0
Broome	Craven Arms	5	0	0	0	0	0	0	0	0	0	0	0	0
Lower Hordley/Bagley Marsh	Ellesmere	0	0	0	0	0	0	0	0	0	0	0	0	0
Tetchill	Ellesmere	0	0	0	0	0	0	0	0	0	0	0	0	0
Angel Bank/Farden	Ludlow	5	0	0	0	0	0	0	0	0	0	0	0	0
Soudley (Great)	Market Drayton	0	0	0	0	0	0	0	0	0	0	0	0	0
Woodseaves	Market Drayton	5	0	0	0	0	0	0	0	0	0	0	0	0
Coundmoor/Evenwood Common	Shrewsbury & Church Stretton	0	0	0	0	0	0	0	0	0	0	0	0	0
Oldbury	Bridgnorth	0	0	0	0	0	0	0	0	0	0	0	0	0
Middleton	Bishops Castle	0	0	0	0	0	0	0	0	0	0	0	0	0
The Hobbins	Bridgnorth	0	0	0	0	0	0	0	0	0	0	0	0	0
Chorley	Cleobury Mortimer	0	0	0	0	0	0	0	0	0	0	0	0	0
Hints	Cleobury Mortimer	0	0	0	0	0	0	0	0	0	0	0	0	0
Lyneal	Ellesmere	0	0	0	0	0	0	0	0	0	0	0	0	0
Eaton Upon Tern	Market Drayton	0	0	0	0	0	0	0	0	0	0	0	0	0
Stoke Heath	Market Drayton	0	0	0	0	0	0	0	0	0	0	0	0	0
Asterley	Minsterely & Pontesbury	0	0	0	0	0	0	0	0	0	0	0	0	0
Plealey	Minsterely & Pontesbury	0	0	0	0	0	0	0	0	0	0	0	0	0
Hopton/Valeswood	Shrewsbury	0	0	0	0	0	0	0	0	0	0	0	0	0
Hollinwood	Wem	0	0	0	0	0	0	0	0	0	0	0	0	0
Stanley Green	Wem	0	0	0	0	0	0	0	0	0	0	0	0	0
Northwood	Wem & Ellesmere	0	0	0	0	0	0	0	0	0	0	0	0	0
Lee Brockhurst	Wem	0	0	0	0	0	0	0	0	0	0	0	0	0
Pontesbury Hill	Minsterely & Pontesbury	0	0	0	0	0	0	0	0	0	0	0	0	0
Homer	Much Wenlock	0	0	0	0	0	0	0	0	0	0	0	0	0
Middle/Lower Hengoed	Oswestry	0	0	0	0	0	0	0	0	0	0	0	0	0
					-		-		0	, v	-			
Forton Heath/Mytton	Shrewsbury	0	0	0	0	0	0	0	0	0	0	0	0	0
Lyth Bank/Lyth Hill	Shrewsbury	0	0	0	0	0	0	0	0	0	0	0	0	0
Shepherds Lane/Calcott	Shrewsbury Market Dreater	0	0	0	0	0	0	0	0	0	0	0	0	0
Chipnall	Market Drayton	0	0	0	0	0	0	0	0	0	0	0	0	0

Settlement	Place Plan	Public House	Petrol Station	Place of Worship	Community Hall	Library	Leisure Centre	Children's Playground	Outdoor Sports Facility	Amenity Green Space	Super Fast Broadband	Employment	Total	Status
(The) Sheet	Ludlow	0	0	0	0	0	0	0	0	0	5	7	17	Other Rural Settlements
Badger	Albrighton	0	0	3	0	3	0	0	0	0	0	0	16	Other Rural Settlements
Oreton	Cleobury Mortimer	0	0	0	4	3	0	0	0	0	5	0	16	Other Rural Settlements
Grafton	Shrewsbury	0	0	4	4	3	0	0	0	0	5	0	16	Other Rural Settlements
Pennerley/The Bog/Tankerville	Bishops Castle	0	0	0	0	0	0	0	0	0	5	5	15	Other Rural Settlements
Ploxgreen	Minsterely & Pontesbury	0	0	0	0	0	0	0	0	0	5	0	15	Other Rural Settlements
Babbinswood	Oswestry	0	0	0	0	0	0	0	0	0	5	5	15	Other Rural Settlements
Maesbury	Oswestry	0	0	0	0	0	0	0	0	0	5	0	15	Other Rural Settlements
Sweeney Mountain/Nant-Y-Caws	Oswestry	0	0	0	0	0	0	0	0	0	5	0	15	Other Rural Settlements
Little Ness	Shrewsbury	0	0	3	4	3	0	0	0	0	5	0	15	Other Rural Settlements
Shrawardine	Shrewsbury	0	0	3	4	3	0	0	0	0	5	0	15	Other Rural Settlements
Stapleton	Shrewsbury	0	0	3	4	3	0	0	0	0	5	0	15	Other Rural Settlements
Edgebolton/Moretonmill	Wem	0	0	0	0	0	0	0	0	0	5	0	15	Other Rural Settlements
Weston And Wixhill	Wem	3	0	3	4	0	0	0	0	0	5	0	15	Other Rural Settlements
Billingsley	Bridgnorth	3	0	3	0	3	0	0	0	0	5	0	14	Other Rural Settlements
Frodesley	Church Stretton	0	0	3	0	0	0	0	0	0	5	0	13	Other Rural Settlements
Rhoswiel	Oswestry	3	0	0	0	0	0	0	0	0	5	5	13	Other Rural Settlements
Treflach	Oswestry	3	0	0	0	0	0	0	0	0	5	0	13	Other Rural Settlements
Hampton Loade	Bridgnorth	4	0	0	0	3	0	0	0	0	5	0	12	Other Rural Settlements
Westhope	Craven Arms	0	0	3	<u> </u>	0	0	0	0	0	5	0	12	Other Rural Settlements
Marchamley	Market Drayton	0	0	0	4	3	0	0	0	0	5	0	12	Other Rural Settlements
Rosehill	Market Drayton	0	0	0	4	0	0	0	0	0	5	0	12	Other Rural Settlements
	Market Drayton	3	0	0	0	3	0	0	0	0	5	0	12	Other Rural Settlements
Pipegate Kinton	Shrewsbury	0	0	3	0	3	0	0	0	0	5	0	11	Other Rural Settlements
		-	0	0	0	0	0	0	0	0	5	0		
Broome	Craven Arms	0	, î	, v	-	•	0	, ,	0	, î		-	10	Other Rural Settlements
Lower Hordley/Bagley Marsh	Ellesmere	0	0	0	0	0	v	0	0	0	5	5	10	Other Rural Settlements
Tetchill	Ellesmere	0	0	0	0	0	0	0	0	0	5	5	10	Other Rural Settlements
Angel Bank/Farden	Ludlow	0	0	0	0	0	0	0	0	0	5	0	10	Other Rural Settlements
Soudley (Great)	Market Drayton	0	0	0	0	0	0	0	0	0	5	5	10	Other Rural Settlements
Woodseaves	Market Drayton	0	0	0	0	0	0	0	0	0	5	0	10	Other Rural Settlements
Coundmoor/Evenwood Common	Shrewsbury & Church Stretton	0	0	3	4	3	0	0	0	0	0	0	10	Other Rural Settlements
Oldbury	Bridgnorth	0	0	0	4	0	0	0	0	0	5	0	9	Other Rural Settlements
Middleton	Bishops Castle	0	0	3	0	0	0	0	0	0	5	0	8	Other Rural Settlements
The Hobbins	Bridgnorth	0	0	0	0	0	0	3	0	0	5	0	8	Other Rural Settlements
Chorley	Cleobury Mortimer	0	0	0	0	3	0	0	0	0	5	0	8	Other Rural Settlements
Hints	Cleobury Mortimer	0	0	0	0	3	0	0	0	0	5	0	8	Other Rural Settlements
Lyneal	Ellesmere	0	0	0	0	3	0	0	0	0	5	0	8	Other Rural Settlements
Eaton Upon Tern	Market Drayton	0	0	0	0	3	0	0	0	0	5	0	8	Other Rural Settlements
Stoke Heath	Market Drayton	0	0	0	0	3	0	0	0	0	5	0	8	Other Rural Settlements
Asterley	Minsterely & Pontesbury	0	0	3	0	0	0	0	0	0	5	0	8	Other Rural Settlements
Plealey	Minsterely & Pontesbury	0	0	3	0	0	0	0	0	0	5	0	8	Other Rural Settlements
Hopton/Valeswood	Shrewsbury	0	0	0	0	3	0	0	0	0	5	0	8	Other Rural Settlements
Hollinwood	Wem	0	0	0	0	3	0	0	0	0	5	0	8	Other Rural Settlements
Stanley Green	Wem	0	0	0	0	3	0	0	0	0	5	0	8	Other Rural Settlements
Northwood	Wem & Ellesmere	3	0	0	0	0	0	0	0	0	5	0	8	Other Rural Settlements
Lee Brockhurst	Wem	0	0	0	4	3	0	0	0	0	0	0	7	Other Rural Settlements
Pontesbury Hill	Minsterely & Pontesbury	0	0	0	0	0	0	0	0	0	5	0	5	Other Rural Settlements
Homer	Much Wenlock	0	0	0	0	0	0	0	0	0	5	0	5	Other Rural Settlements
Middle/Lower Hengoed	Oswestry	0	0	0	0	0	0	0	0	0	5	0	5	Other Rural Settlements
Forton Heath/Mytton	Shrewsbury	0	0	0	0	0	0	0	0	0	5	0	5	Other Rural Settlements
Lyth Bank/Lyth Hill	Shrewsbury	0	0	0	0	0	0	0	0	0	5	0	5	Other Rural Settlements
Shepherds Lane/Calcott	Shrewsbury	0	0	0	0	0	0	0	0	0	5	0	5	Other Rural Settlements
Chipnall	Market Drayton	0	0	0	0	3	0	0	0	0	0	0	3	Other Rural Settlements